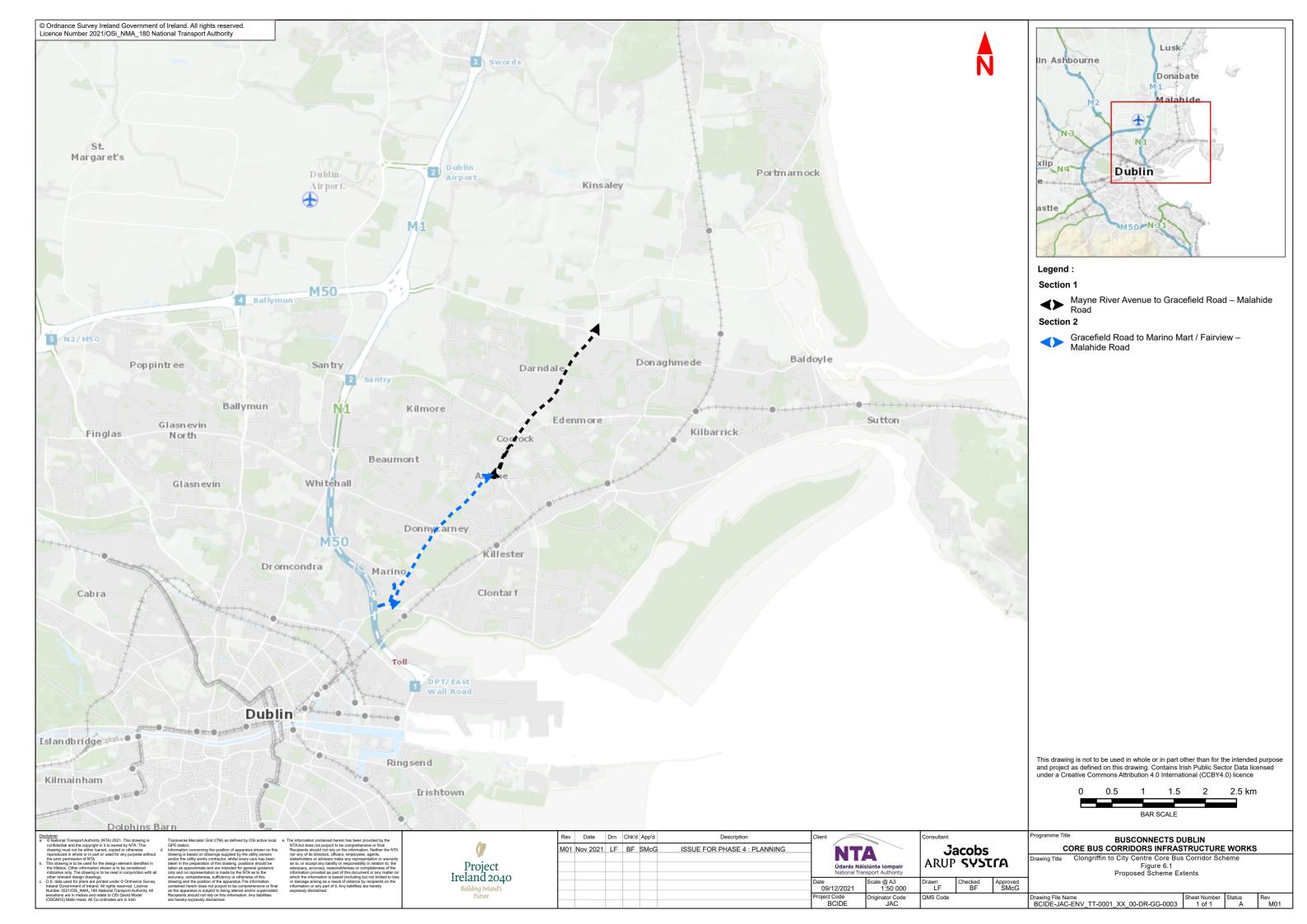
6.1Proposed Scheme Extents




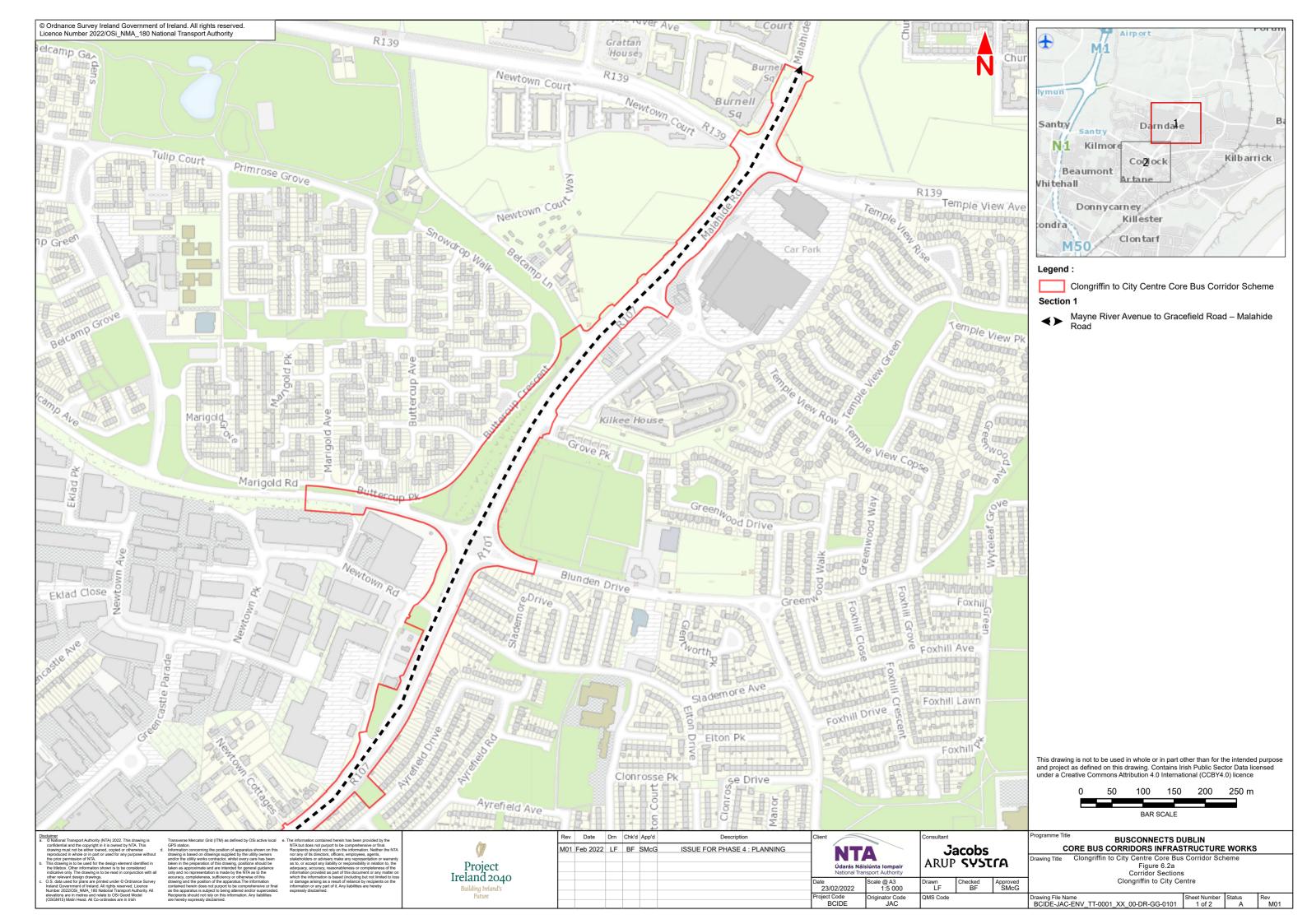


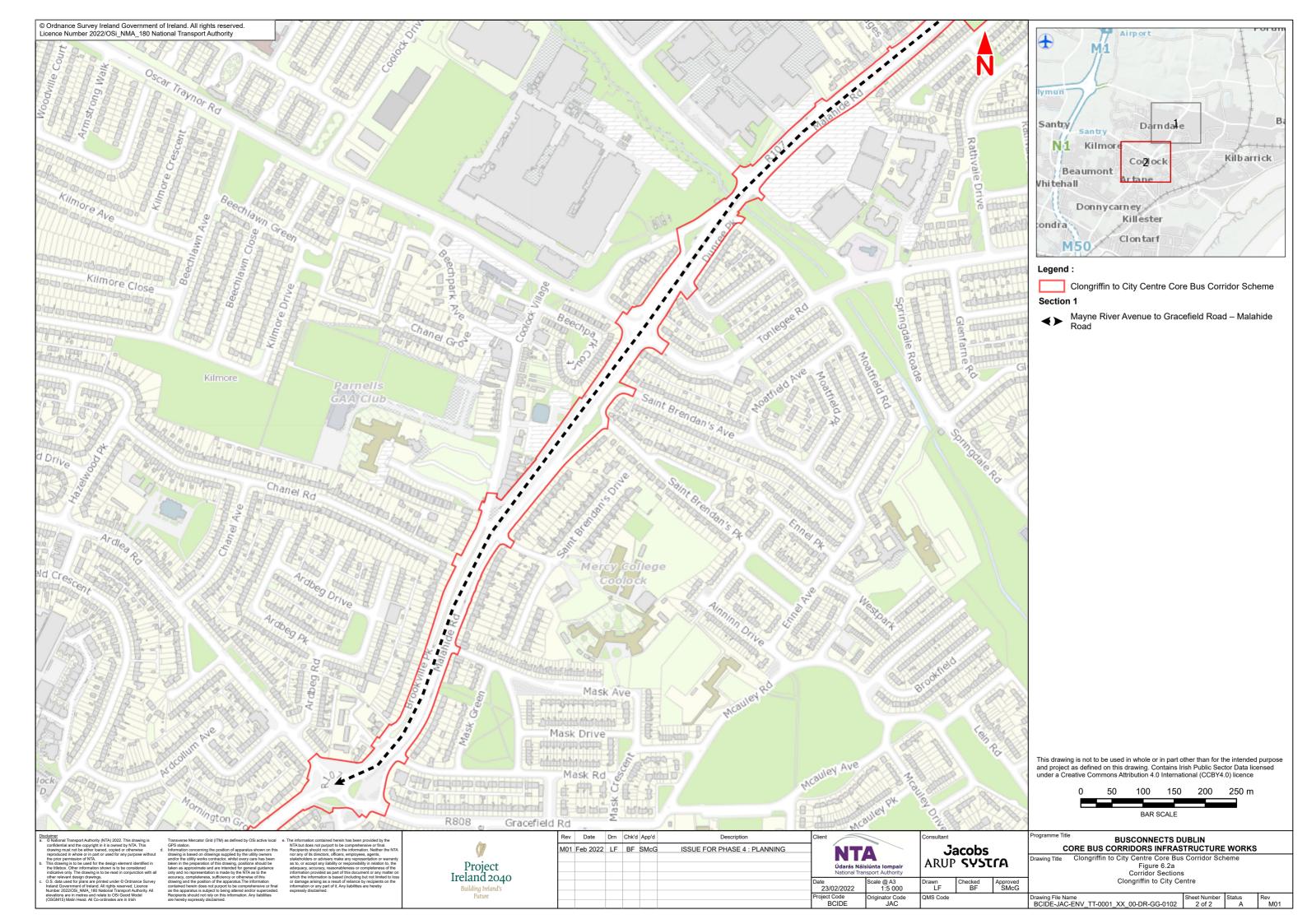


6.2aCorridor Sections





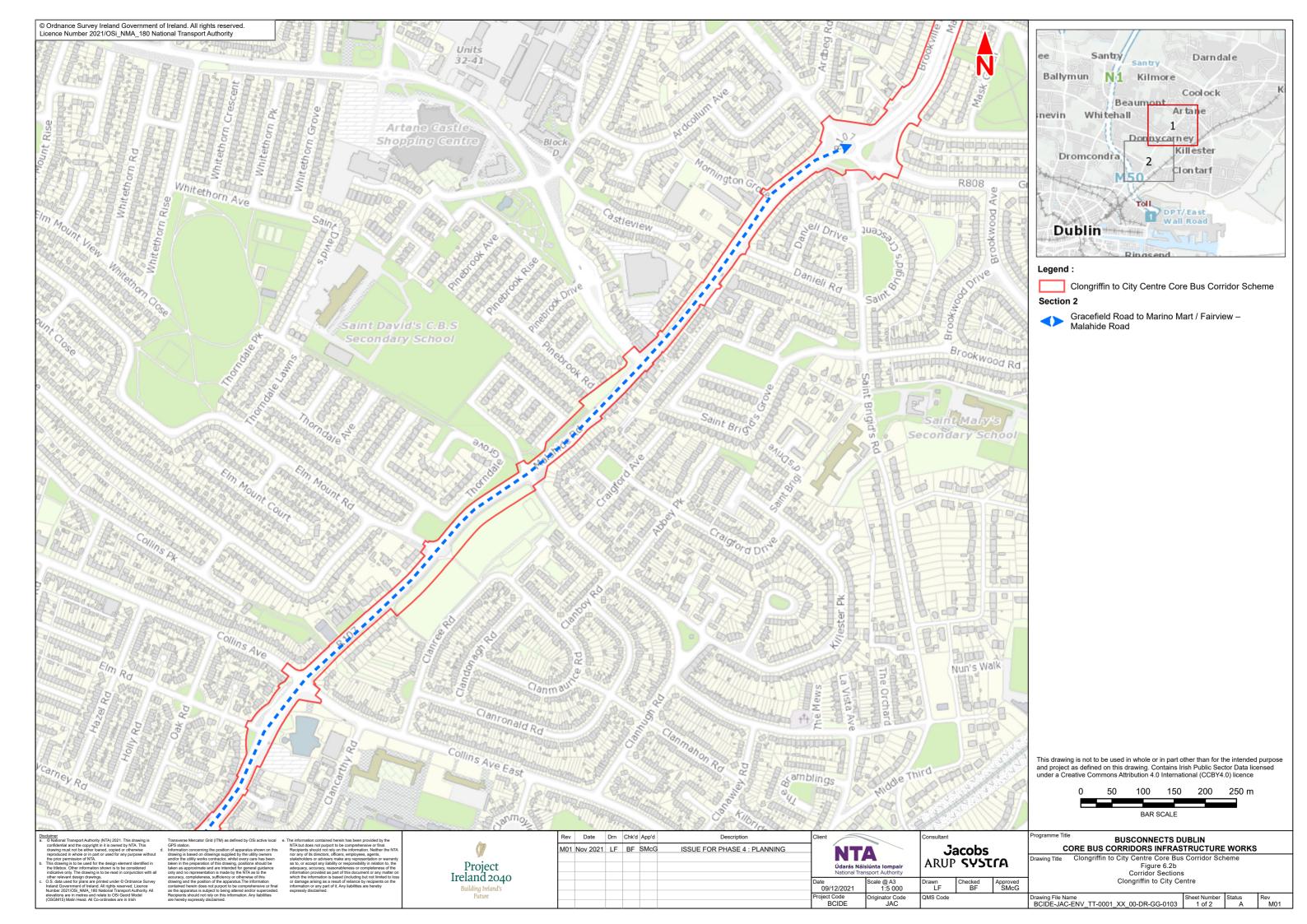


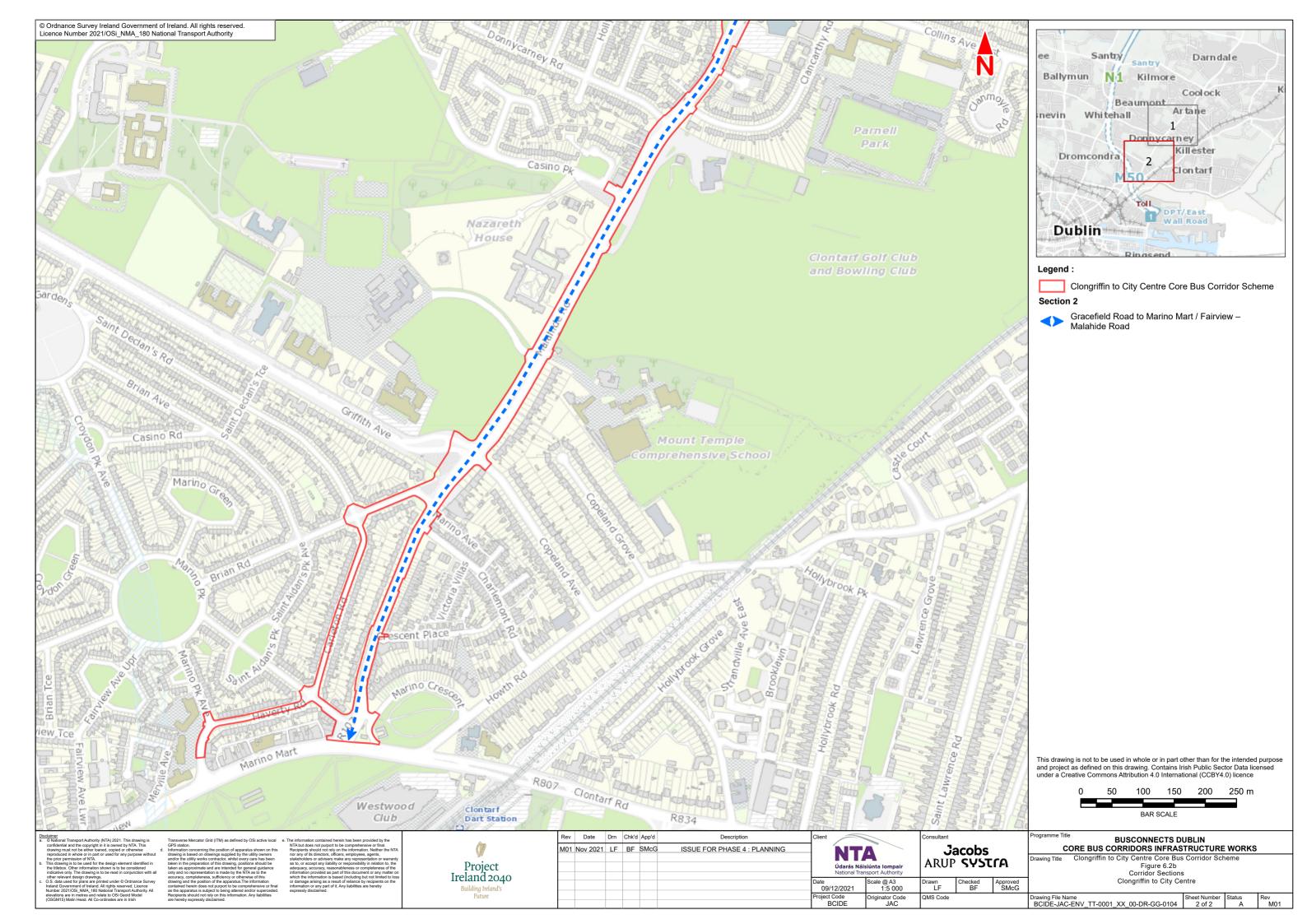


6.2bCorridor Sections





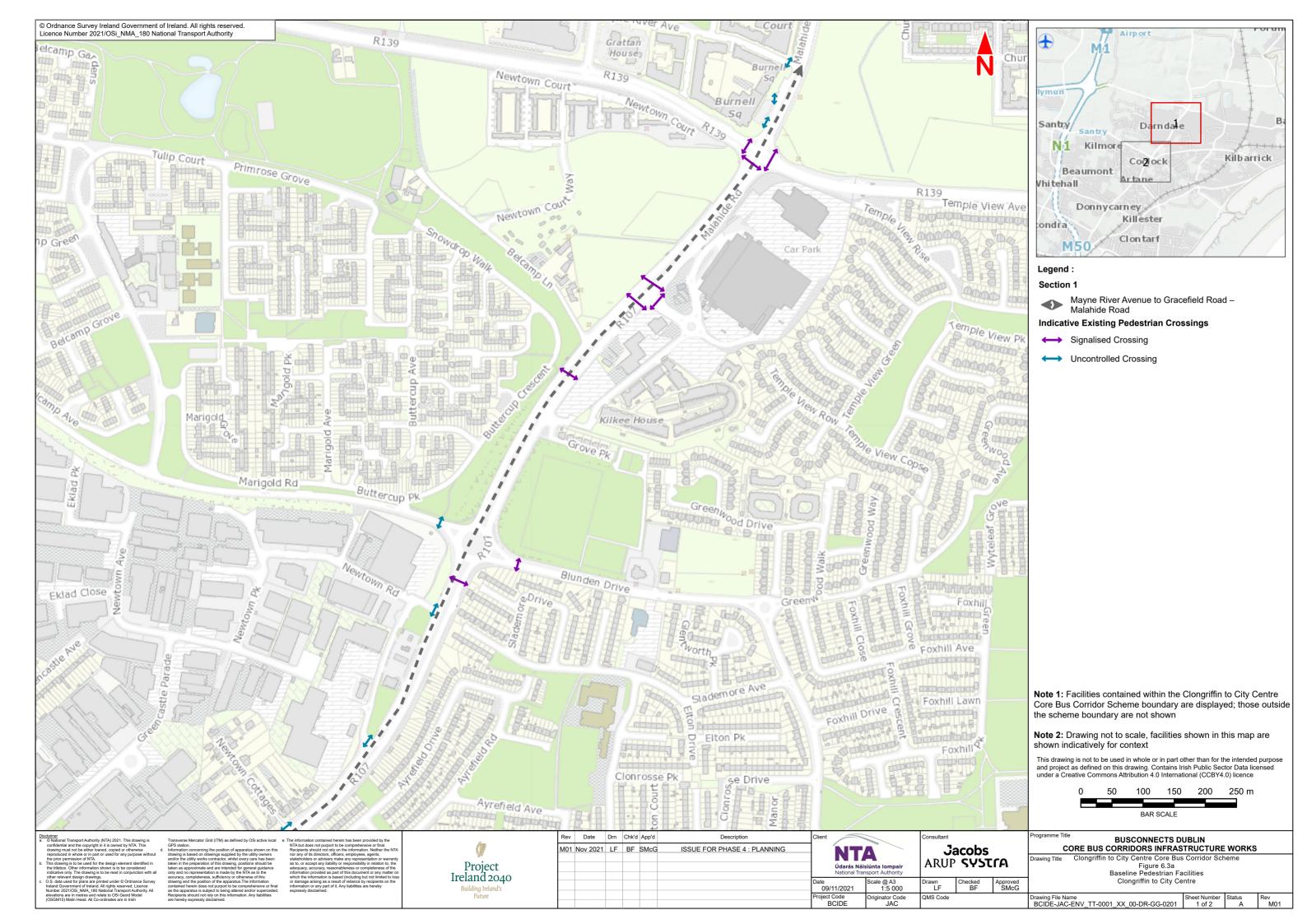


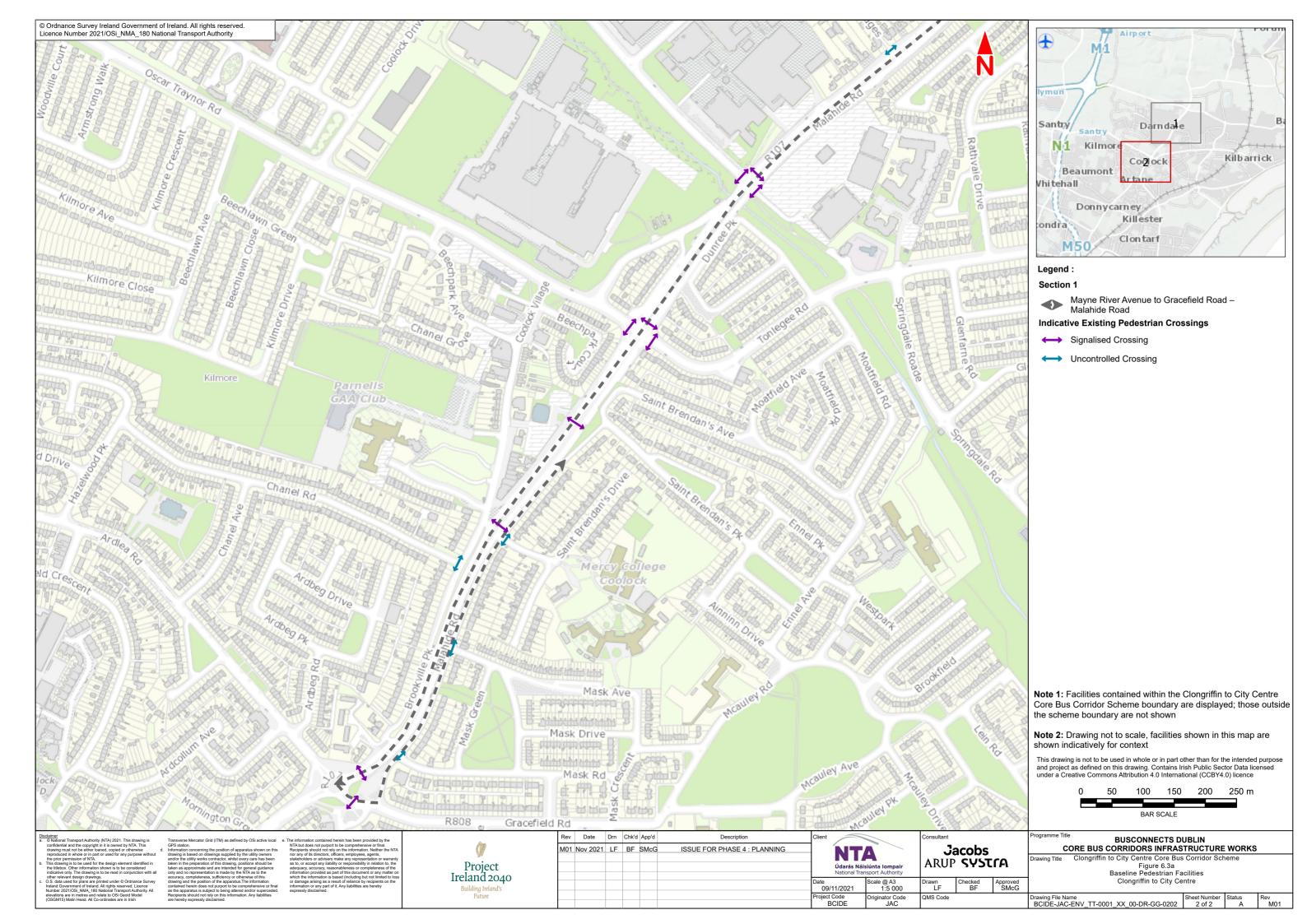


6.3a
Baseline
Pedestrian
Facilities






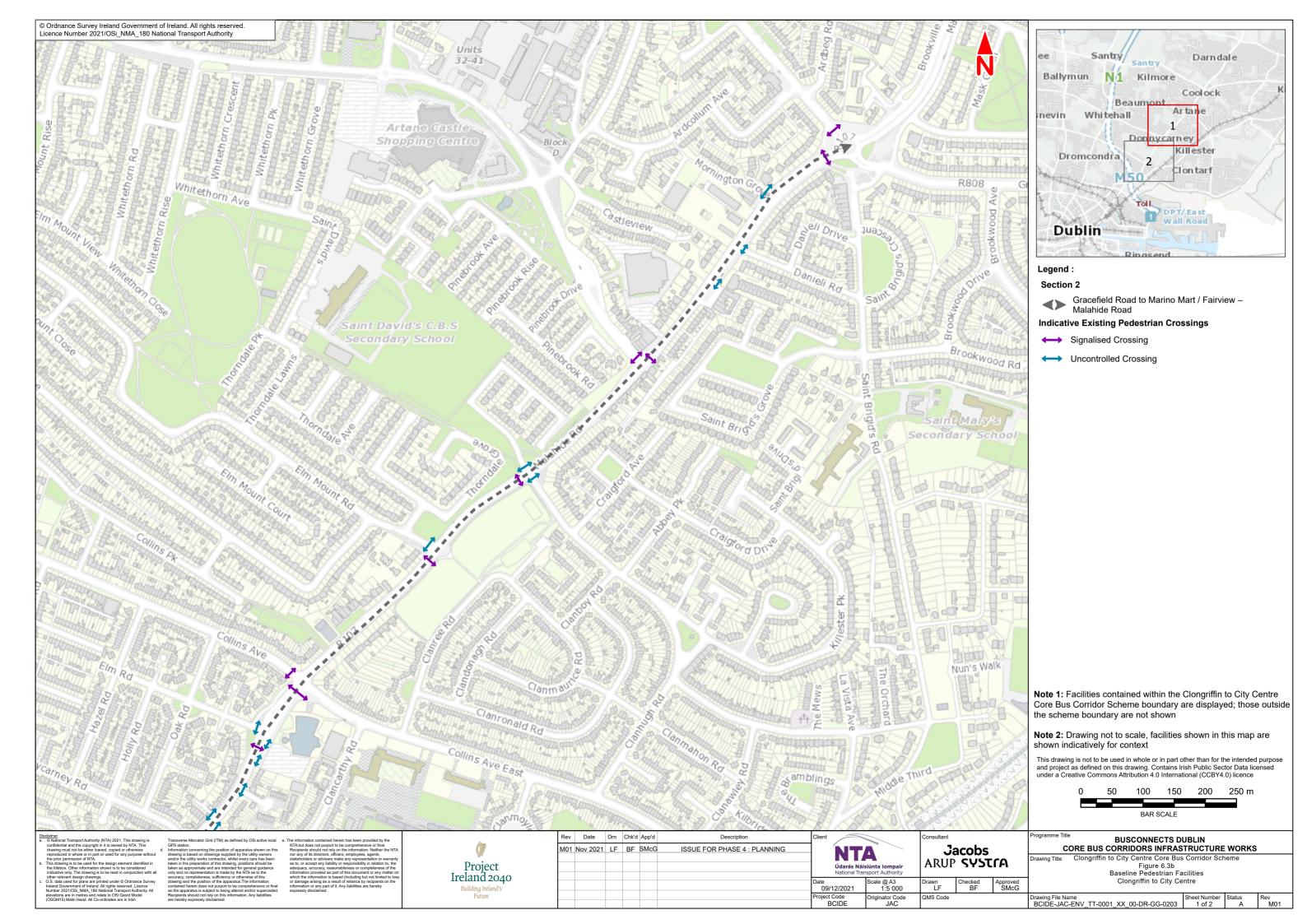


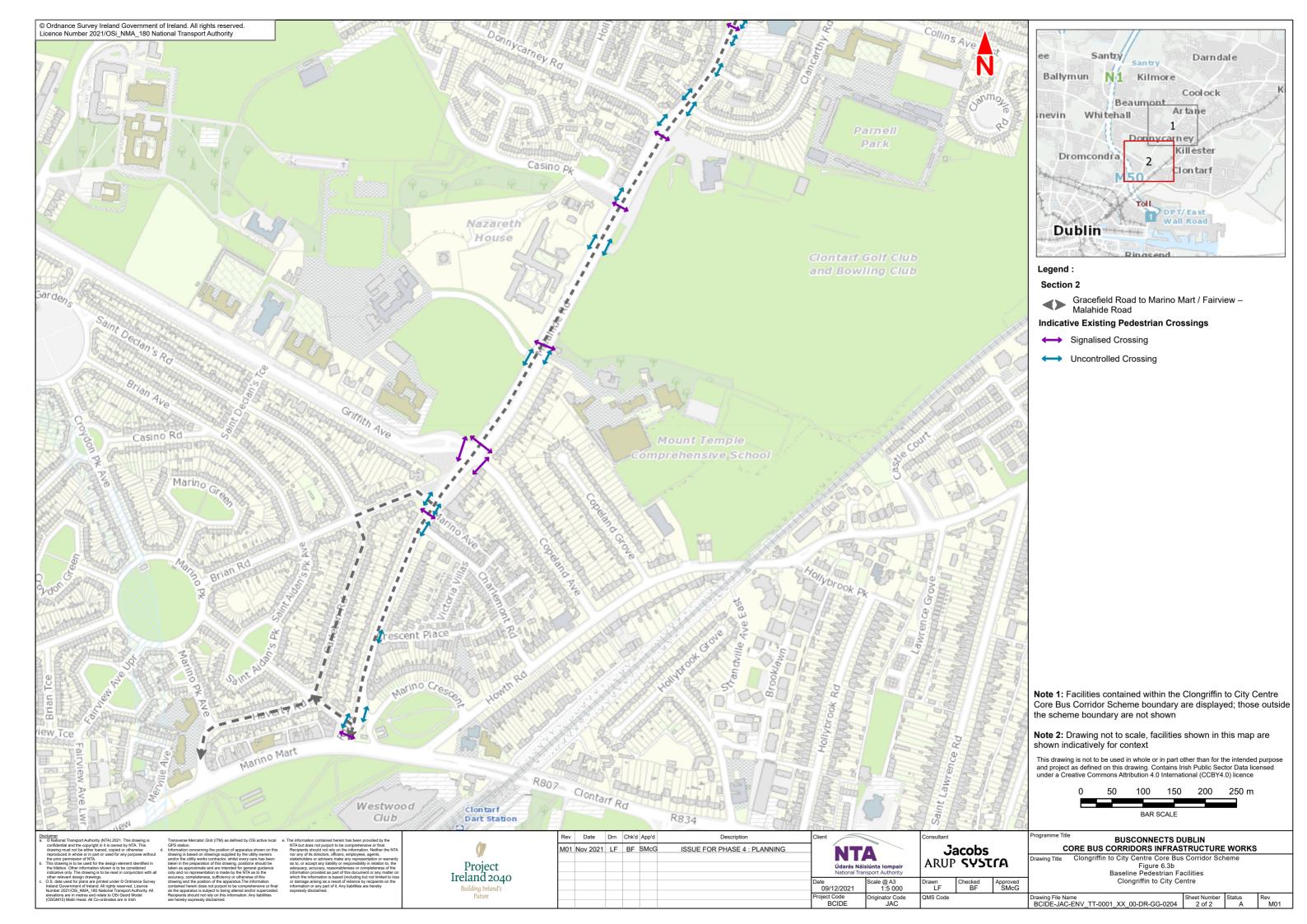


6.3b
Baseline
Pedestrian
Facilities





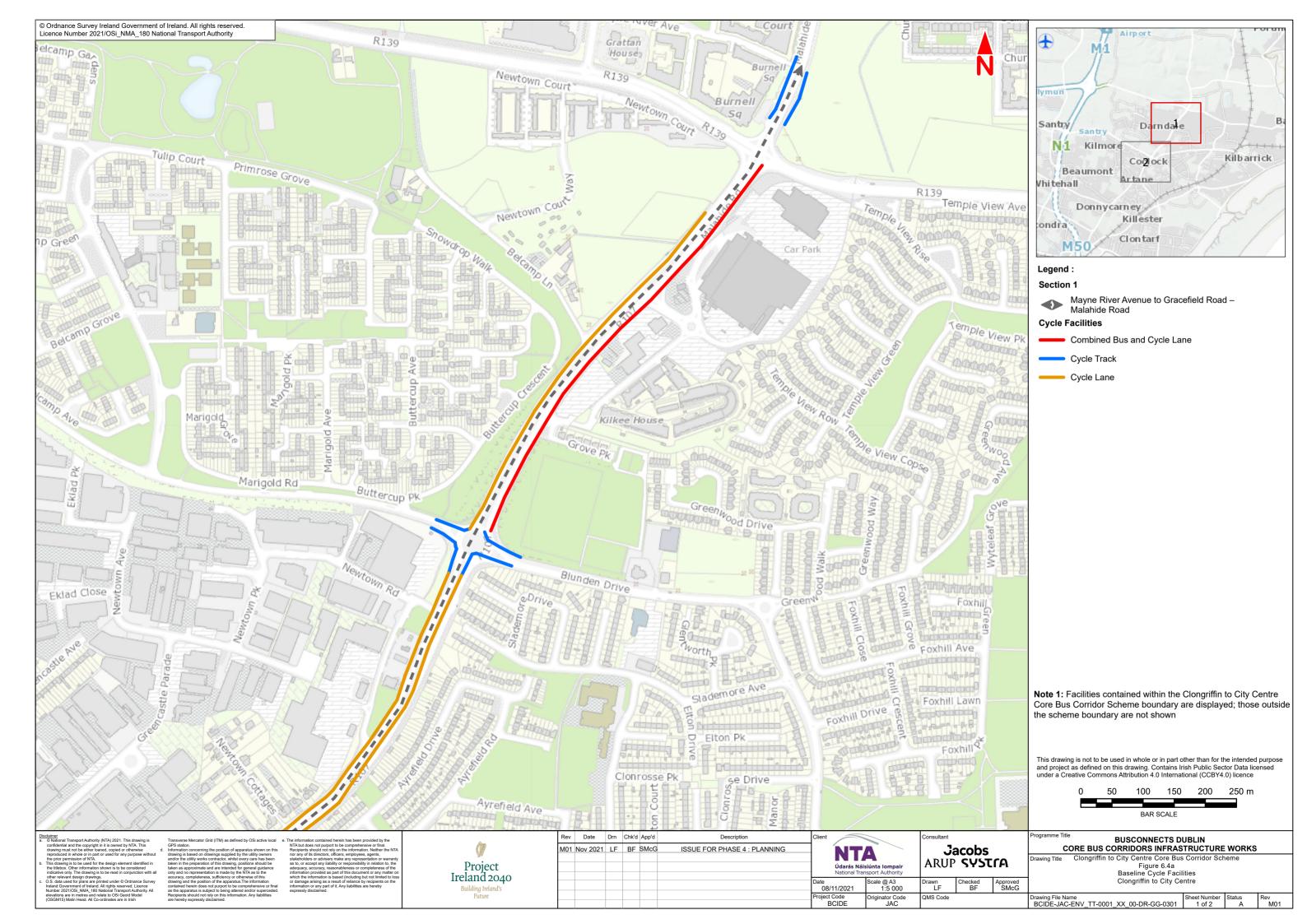


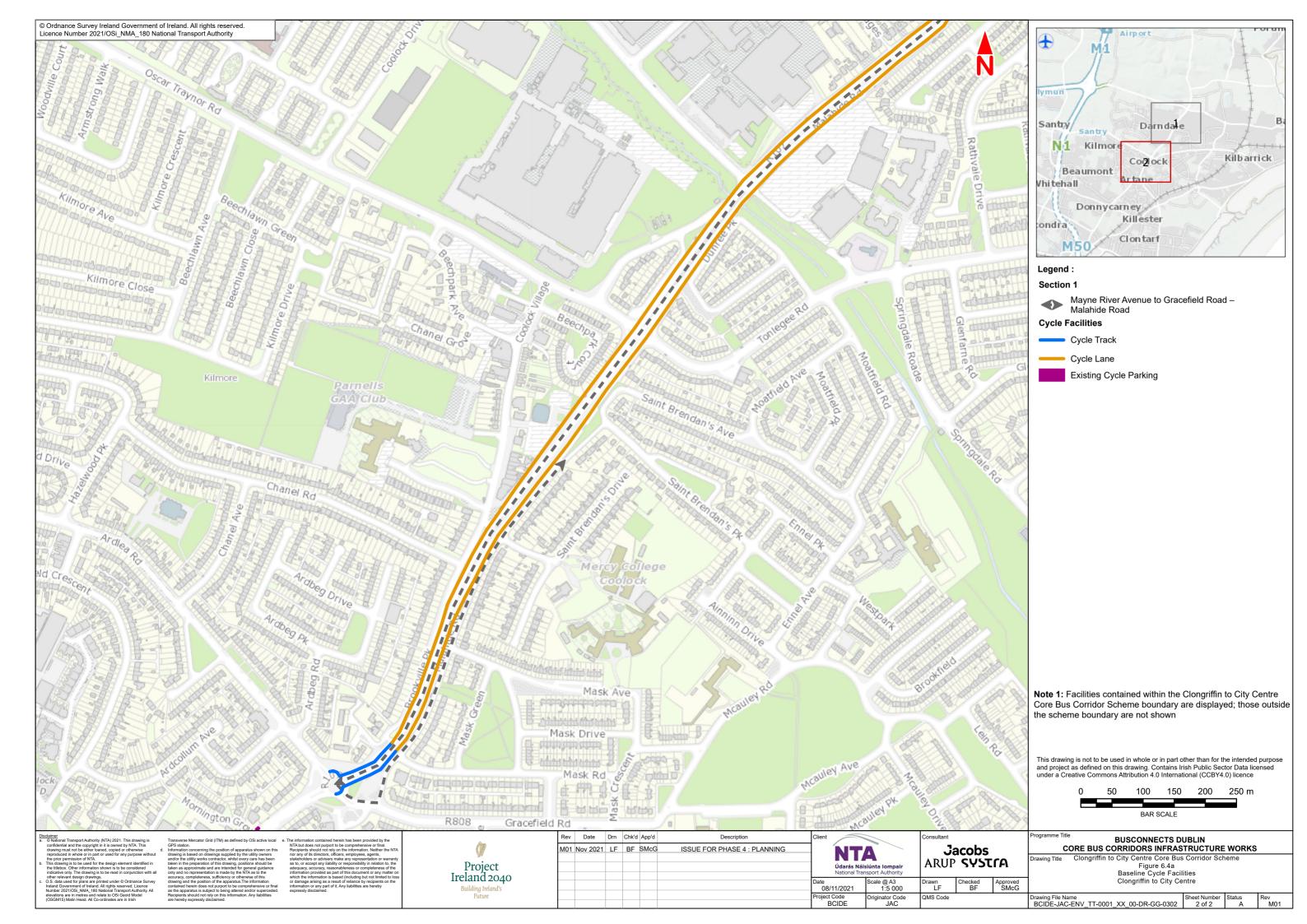


6.4aBaseline
Cycle Facilities





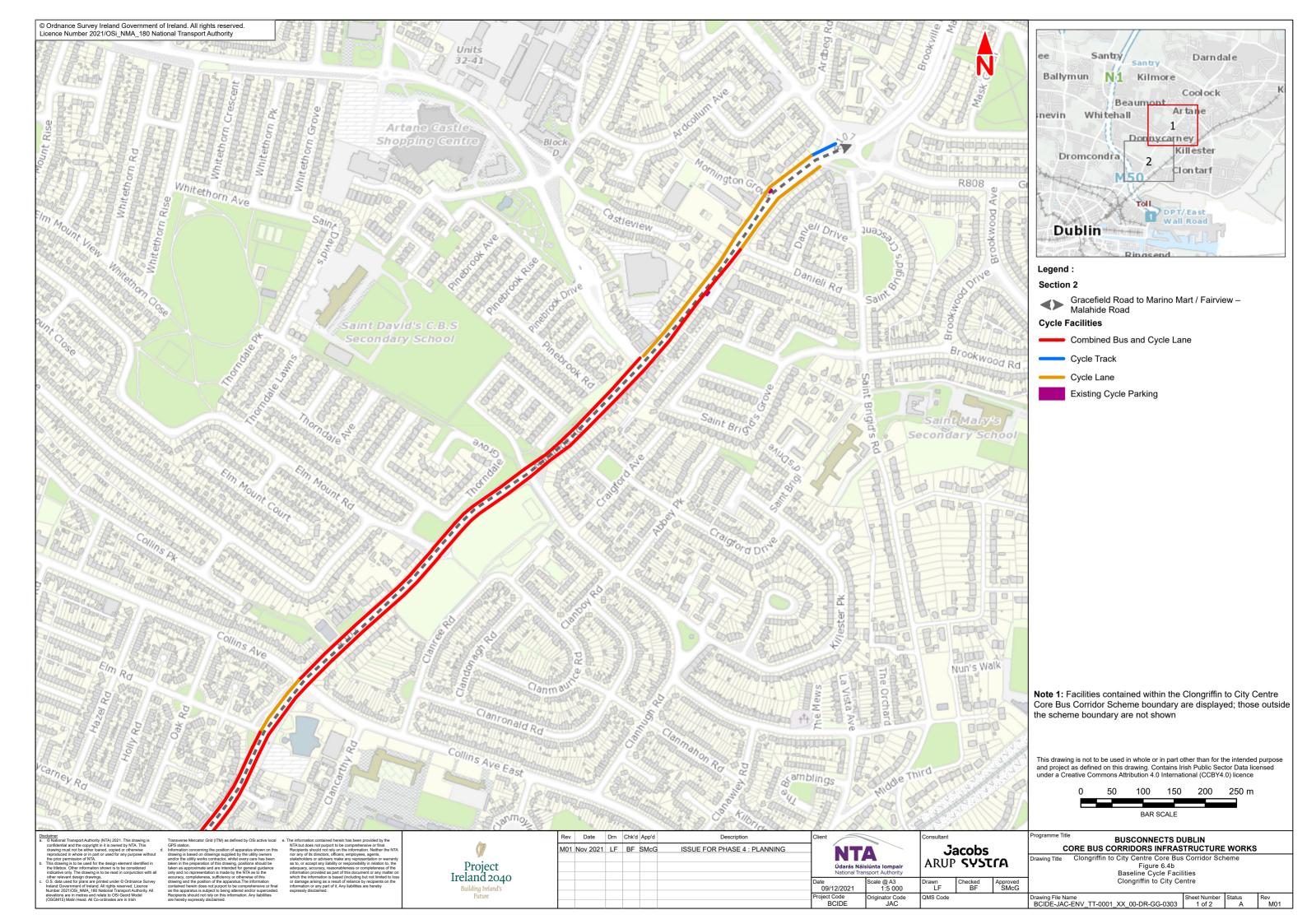


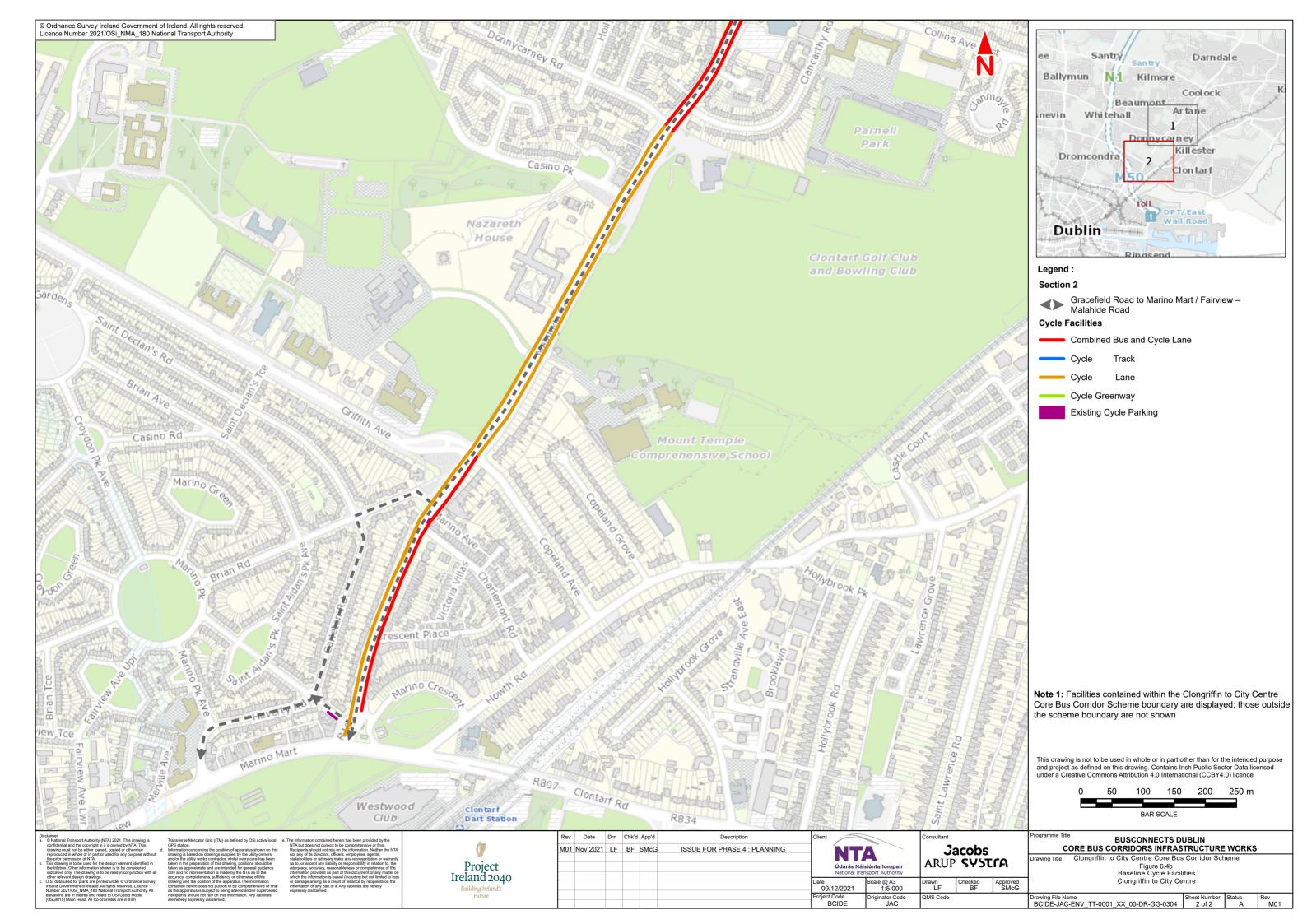


6.4bBaseline
Cycle Facilities






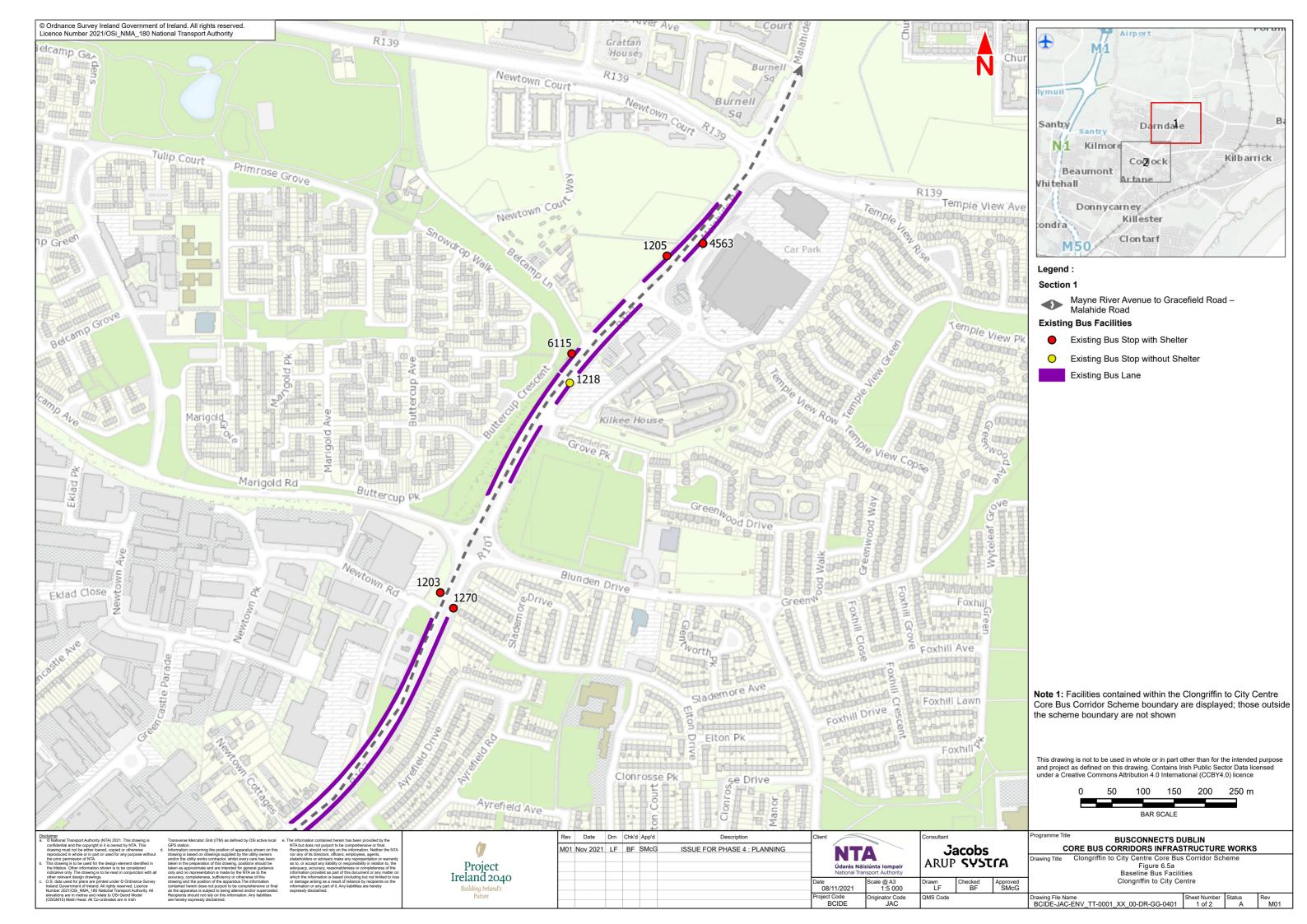


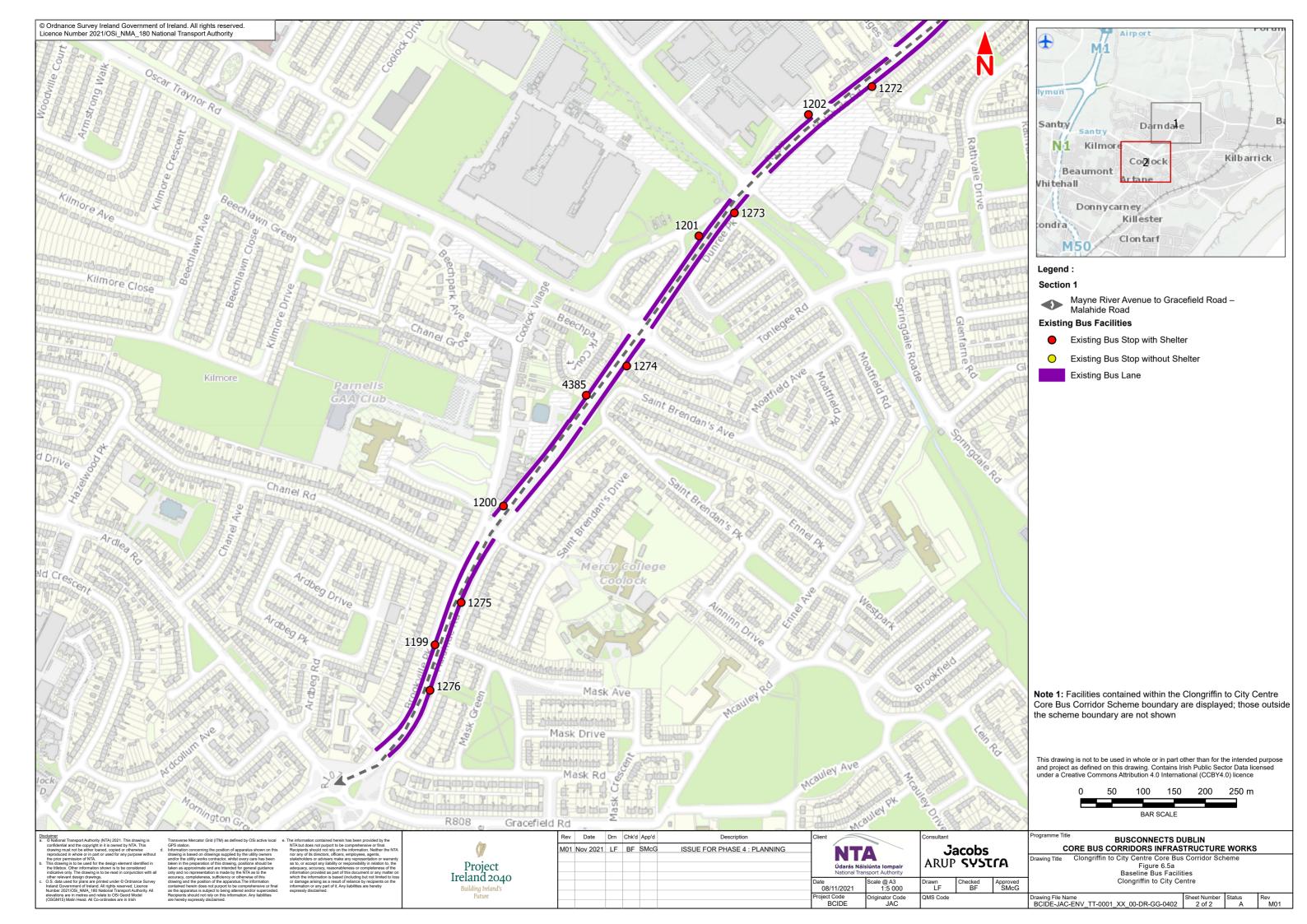


6.5aBaseline
Bus Facilities





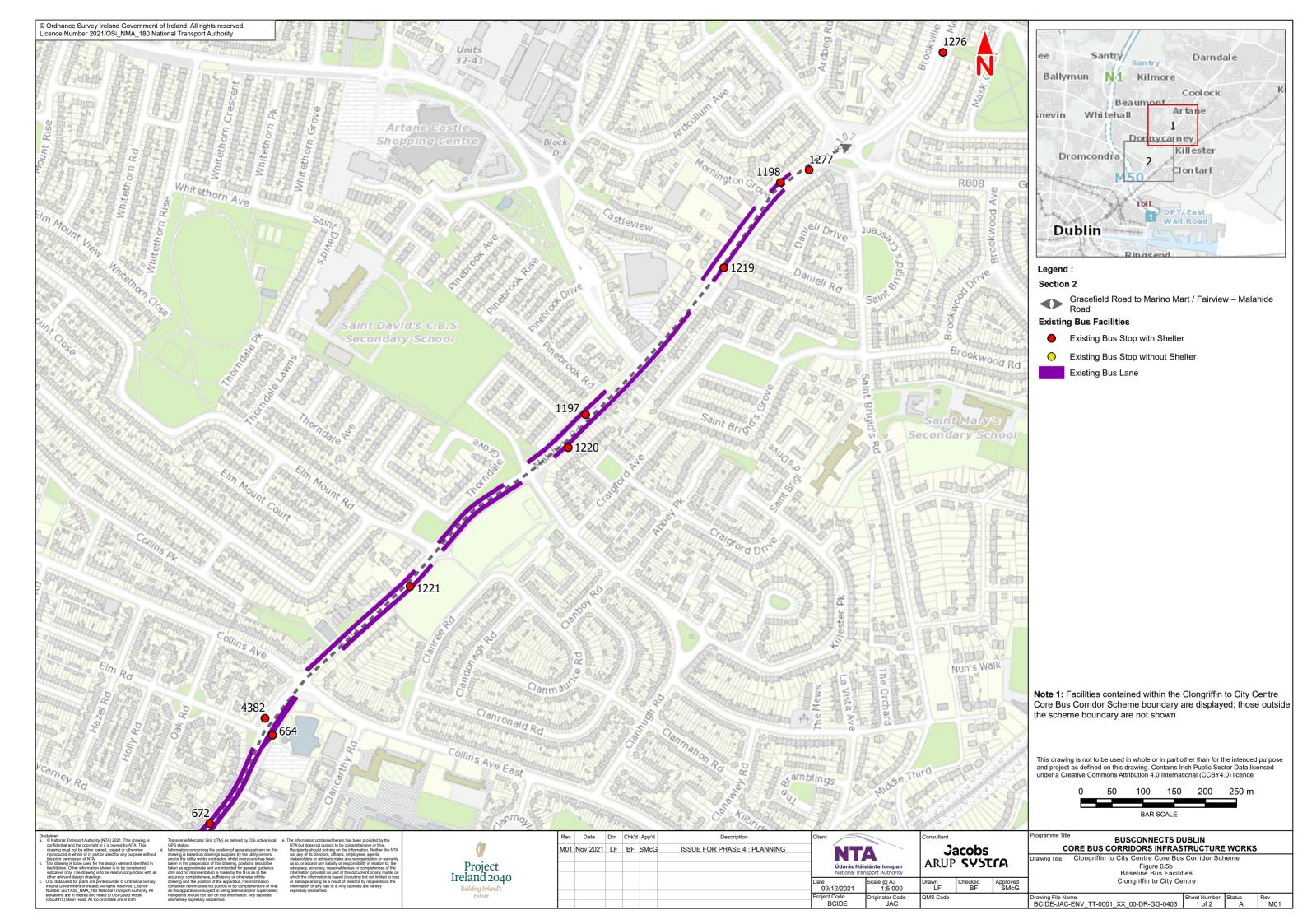


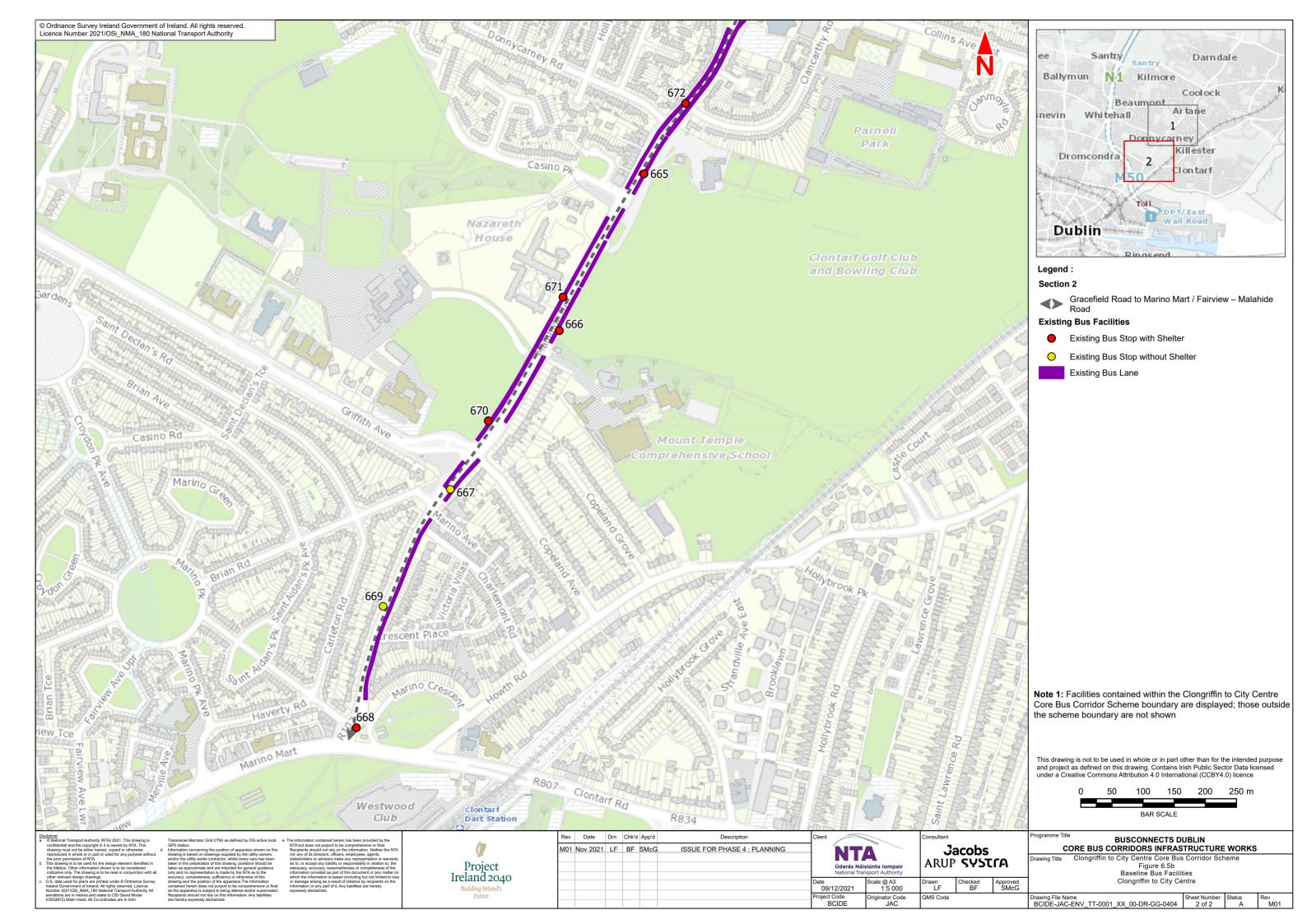


6.5bBaseline
Bus Facilities









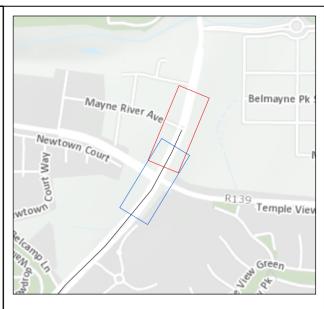
6.6 Key Junctions Aerial Images











Clongriffin to City Centre Core Bus Corridor Scheme

A) R107 Malahide Road/Mayne River Avenue 3-arm Priority Junction

B) R107 Malahide Road/R139 Northern Cross Route Extension/R139 Clarehall Avenue 4-arm Signalised Junction

This drawing is not to be used in whole or in part other than for the intended purpose and project as defined on this drawing. Contains Irish Public Sector Data licensed under a Creative Commons Attribution 4.0 International (CCBY4.0) licence



B) R107 MALAHIDE ROAD/R139 NORTHERN CROSS ROUTE EXTENSION/R139 CLAREHALL AVENUE 4-ARM SIGNALISED

Project Ireland 2040

| Rev | Date | Drn | Chk'd | App'd | Description | Ic |
|-----|----------|-----|-------|-------|------------------------------|----|
| M01 | Nov 2021 | LF | GM | SMcG | ISSUE FOR PHASE 4 : PLANNING |] |
| | | | | | | l |
| | | | | | | 1 |
| | | | | | | Б |
| | | | | | | ┢ |

| | | Consultant Ja ARUP | scob |
|-----------|------------|----------------------|---------|
| 9/11/2021 | Scale @ A3 | Drawn | Checked |
| | 1:600 | LF | GM |

bs YST(A Drawn LF Checked GM

BUSCONNECTS DUBLIN
CORE BUS CORRIDORS INFRASTRUCTURE WORKS

Clongriffin to City Centre Core Bus Corridor Scheme Figure 6.6 Aerial Views of Key Junctions





This drawing is not to be used in whole or in part other than for the intended purpose and project as defined on this drawing. Contains Irish Public Sector Data licensed under a Creative Commons Attribution 4.0 International (CCBY4.0) licence

BAR SCALE

Clongriffin to City Centre Core Bus Corridor Scheme

A) R107 Malahide Road/Clarehall Shopping Centre 3-arm Signalised Junction

B) R107 Malahide Road/Belcamp Lane 3-arm Priority Junction

B) R107 MALAHIDE ROAD/BELCAMP LANE 3-ARM PRIORITY JUNCTION

| Ø |
|--------------------|
| Project |
| Ireland 2040 |
| Building Ireland's |
| Future |

| Rev | Date | Drn | CPKI | App'd | Description | 1 |
|-----|----------|------|-------|-------|------------------------------|----|
| rev | Date | DIII | Cliku | App u | Description | ľ۰ |
| M01 | Nov 2021 | LF | GM | SMcG | ISSUE FOR PHASE 4 : PLANNING | L |
| | | | | | | 1 |
| | | | | | | 1 |
| _ | | | | - | | Ł |
| _ | | | | | | 占 |
| | | | | | | ľ |
| | | | | | | Ъ |

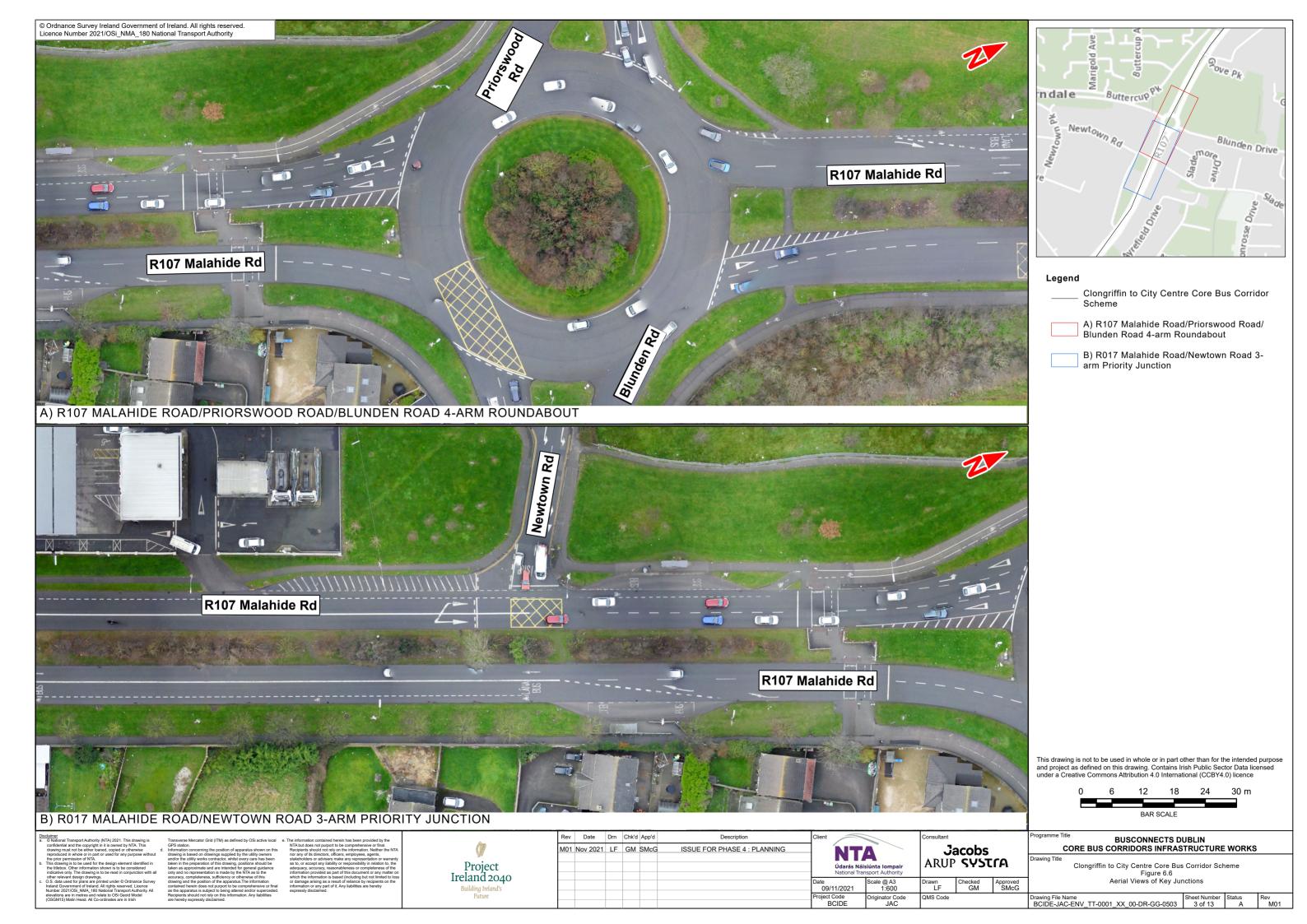
| nt Common of the | Consulta | |
|--|------------------------------------|-------------|
| | siúnta lompair esport Authority | AR |
| 9/11/2021 | Scale @ A3 1:600 | Drawn LF |

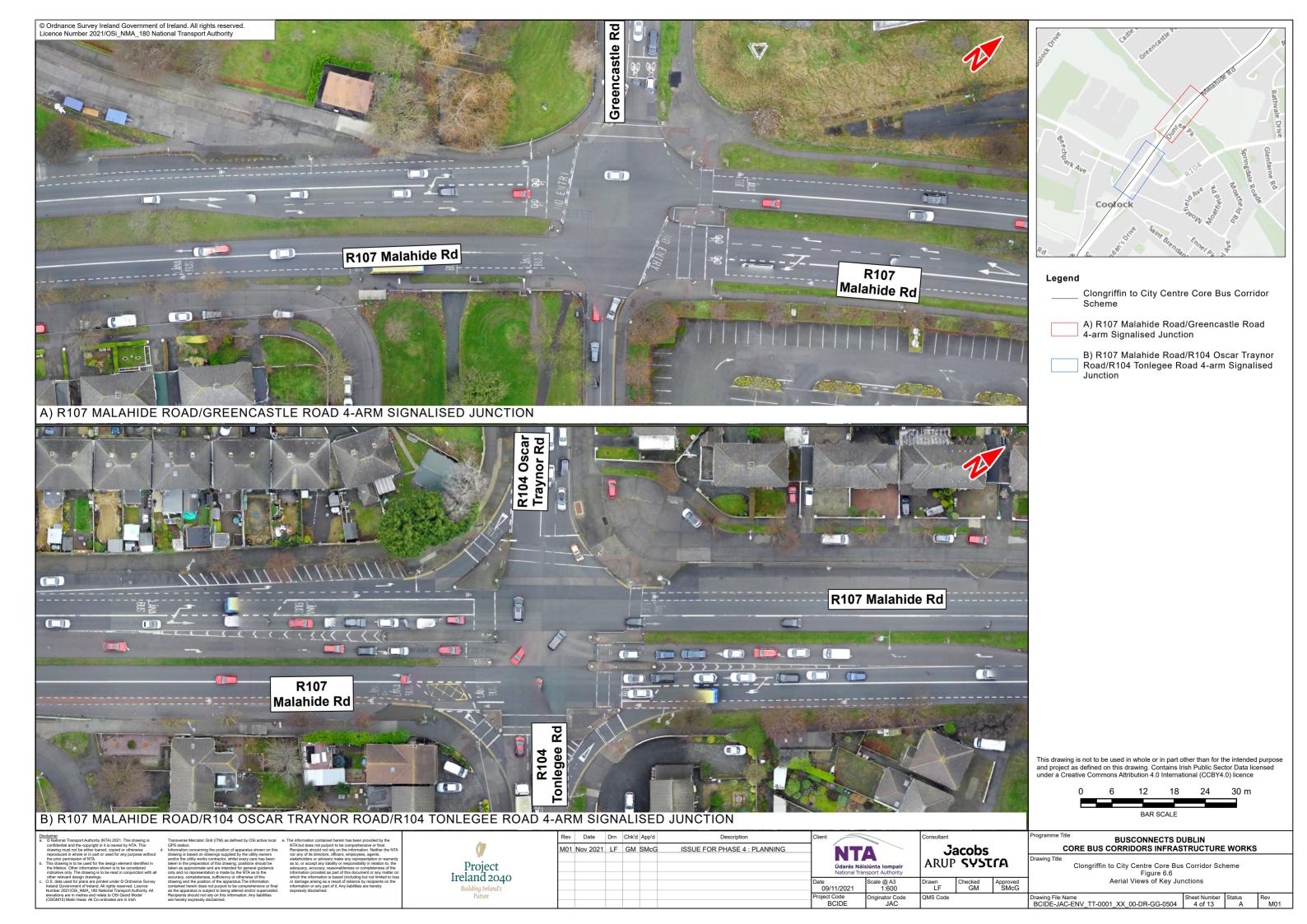
Jacobs UP SYSTIA

Drawn LF Checked GM BUSCONNECTS DUBLIN
CORE BUS CORRIDORS INFRASTRUCTURE WORKS

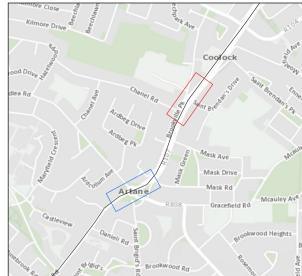
Newtown

Clongriffin to City Centre Core Bus Corridor Scheme Figure 6.6 Aerial Views of Key Junctions









Clongriffin to City Centre Core Bus Corridor Scheme

A) R107 Malahide Road/Brookville Park 4-arm Priority Junction

B) R107 Malahide Road/Ardlea Road/R808 Gracefield Road 4-arm Roundabout

R107 Malahide Rd R107 Malahide Rd B) R107 MALAHIDE ROAD/ARDLEA ROAD/R808 GRACEFIELD ROAD 4-ARM ROUNDABOUT

This drawing is not to be used in whole or in part other than for the intended purpose and project as defined on this drawing. Contains Irish Public Sector Data licensed under a Creative Commons Attribution 4.0 International (CCBY4.0) licence



Project Ireland 2040

| M01 | Nov 2021 | LF | GM | SMcG | ISSUE FOR PHASE 4 : PLANNING |
|-----|----------|----|----|------|------------------------------|
| | | | | | |
| | | | | | |
| | | | | | |
| | | | | | |
| | | | | | |

Rev Date Drn Chk'd App'd

Jacobs

ate 09/11/2021 Scale @ A3 1:600 Drawn LF Checked GM

ARUP SYSTIA

Title BUSCONNECTS DUBLIN CORE BUS CORRIDORS INFRASTRUCTURE WORKS

Clongriffin to City Centre Core Bus Corridor Scheme Figure 6.6 Aerial Views of Key Junctions



Clongriffin to City Centre Core Bus Corridor Scheme

A) R107 Malahide Road/Kilmore Road 3-arm Signalised Junction

B) R107 Malahide Road/Killester Road/St David's Wood 4-arm Signalised Junction



This drawing is not to be used in whole or in part other than for the intended purpose and project as defined on this drawing. Contains Irish Public Sector Data licensed under a Creative Commons Attribution 4.0 International (CCBY4.0) licence



B) R107 MALAHIDE ROAD/KILLESTER ROAD/ST DAVID'S WOOD 4-ARM SIGNALISED JUNCTION

| Ø |
|--------------------|
| Project |
| Ireland 2040 |
| Building Ireland's |
| Future |

| Rev | Date | Drn | Chk'd | App'd | Description | С |
|-----|----------|-----|-------|-------|------------------------------|---|
| M01 | Nov 2021 | LF | GM | SMcG | ISSUE FOR PHASE 4 : PLANNING | 1 |
| | | | | | | l |
| | | | | | | ł |
| | | | | | | D |
| | | | | | | L |

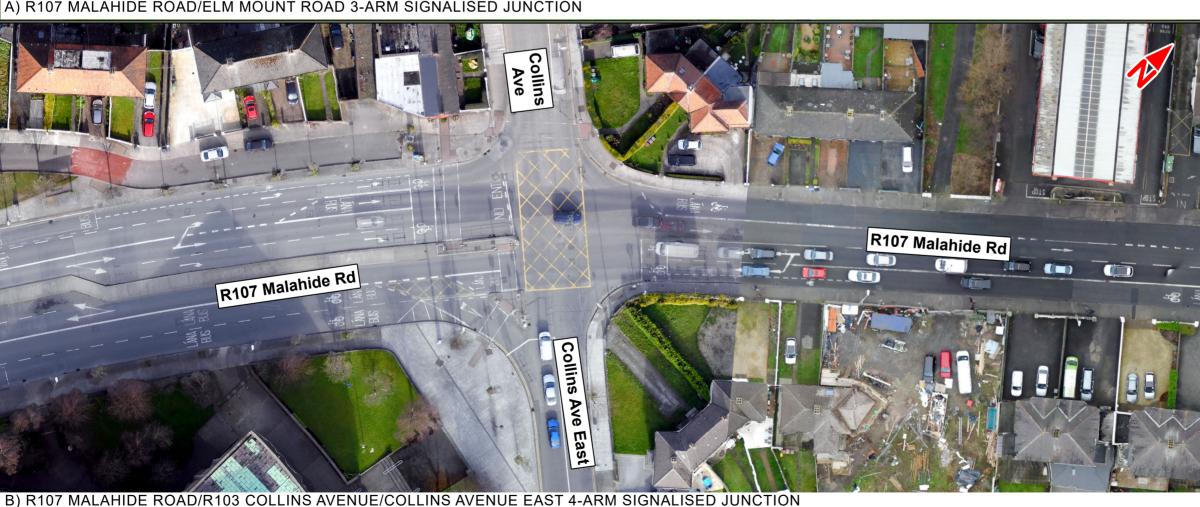
| | Consultant |
|---------------------------------|------------------|
| NTA Idarás Náisiúnta Iompair | Jacob ARUP SY |
| lational Transport Authority | |

bs YST(A 1:600 Drawn LF Checked Approved SMcG Title BUSCONNECTS DUBLIN CORE BUS CORRIDORS INFRASTRUCTURE WORKS

Clongriffin to City Centre Core Bus Corridor Scheme Figure 6.6 Aerial Views of Key Junctions

Drawing File Name BCIDE-JAC-ENV_TT-0001_XX_00-DR-GG-0506 Sheet Number 6 of 13





This drawing is not to be used in whole or in part other than for the intended purpose and project as defined on this drawing. Contains Irish Public Sector Data licensed under a Creative Commons Attribution 4.0 International (CCBY4.0) licence



| Project |
|--------------------|
| Ireland 2040 |
| Building Ireland's |

| | Rev | Date | Drn | Chk'd | App'd | Description | CI |
|-----|-----|----------|-----|-------|-------|------------------------------|----|
| | M01 | Nov 2021 | LF | GM | SMcG | ISSUE FOR PHASE 4 : PLANNING | |
| | | | | | | | l |
| | | | | | | | l |
| | | | | | | | Da |
| - 1 | | | | | | | L |

| | Consultant |
|--|------------|
| Údarás Náisiúnta lompair National Transport Authority | ARU |

1:600

Jacobs IP SYSTIA Drawn LF

Checked GM

Title BUSCONNECTS DUBLIN CORE BUS CORRIDORS INFRASTRUCTURE WORKS

Donnycarney

arm Signalised Junction

Signalised Junction

Clongriffin to City Centre Core Bus Corridor Scheme

A) R107 Malahide Road/Elm Mount Road 3-

B) R107 Malahide Road/R103 Collins Avenue/Collins Avenue East 4-arm

Clanronald R&

Clongriffin to City Centre Core Bus Corridor Scheme Figure 6.6 Aerial Views of Key Junctions



A) R107 MALAHIDE ROAD/ELM ROAD 3-ARM PRIORITY JUNCTION



Donnycarney Clancated

Legend

Clongriffin to City Centre Core Bus Corridor Scheme

A) R107 Malahide Road/Elm Road 3-arm Priority Junction

B) R107 Malahide Road/Donnycarney Church Car Park 3-arm Priority Junction

This drawing is not to be used in whole or in part other than for the intended purpose and project as defined on this drawing. Contains Irish Public Sector Data licensed under a Creative Commons Attribution 4.0 International (CCBY4.0) licence



| Ø |
|--------------------|
| Project |
| Ireland 2040 |
| Building Ireland's |
| Eurteren |

| _ | | _ | _ | _ | |
|-----|----------|-----|-------|-------|------------------------------|
| Rev | Date | Drn | Chk'd | App'd | Description |
| M01 | Nov 2021 | LF | GM | SMcG | ISSUE FOR PHASE 4 : PLANNING |
| | | | | | |
| | | | | | |
| | | | | | |
| | | | | | |
| | | | | | |


| ient | | |
|------|------------------------------|--|
| | | |
| | NTA | |
| | Údarás Náisiúnta Iompair | |
| | National Transport Authority | |

Jacobs ARUP SYSTIA ate 09/11/2021 Scale @ A3 1:600

Drawn LF Checked GM Title BUSCONNECTS DUBLIN CORE BUS CORRIDORS INFRASTRUCTURE WORKS

Clongriffin to City Centre Core Bus Corridor Scheme Figure 6.6 Aerial Views of Key Junctions

Drawing File Name
BCIDE-JAC-ENV_TT-0001_XX_00-DR-GG-0508
Sheet Number
8 of 13







Clongriffin to City Centre Core Bus Corridor Scheme

A) R107 Malahide Road/Clancarthy Road 3-arm Priority Junction

B) R107 Malahide Road/Donnycarney Road 3-arm Priority Junction

This drawing is not to be used in whole or in part other than for the intended purpose and project as defined on this drawing. Contains Irish Public Sector Data licensed under a Creative Commons Attribution 4.0 International (CCBY4.0) licence



| Project |
|--------------------|
| Ireland 2040 |
| Building Ireland's |
| Future |

| Re | v | Date | Drn | Chk'd | App'd | Description | c |
|----------|-----|----------|-----|-------|-------|------------------------------|---|
| MO | 1 1 | Nov 2021 | LF | GM | SMcG | ISSUE FOR PHASE 4 : PLANNING |] |
| | 4 | | | | | | l |
| | - | | | | | | l |
| \vdash | | | | | | | ī |
| - | - | | | | | | L |

NTA

09/11/2021

Scale @ A3 1:600


Jacobs ARUP SYSTIA

Drawn LF Checked GM

Title BUSCONNECTS DUBLIN CORE BUS CORRIDORS INFRASTRUCTURE WORKS

Clongriffin to City Centre Core Bus Corridor Scheme Figure 6.6 Aerial Views of Key Junctions

Drawing File Name
BCIDE-JAC-ENV_TT-0001_XX_00-DR-GG-0509
Sheet Number
9 of 13





Clancat Nazareth House and

Legend

Clongriffin to City Centre Core Bus Corridor Scheme

A) R107 Malahide Road/Casino Park 3-arm Signalised Junction

B) R107 Malahide Road/Nazareth House/ Clontarf Golf Club 4-arm Priority Junction

This drawing is not to be used in whole or in part other than for the intended purpose and project as defined on this drawing. Contains Irish Public Sector Data licensed under a Creative Commons Attribution 4.0 International (CCBY4.0) licence



B) R107 MALAHIDE ROAD/NAZARETH HOUSE/CLONTARF GOLF CLUB 4-ARM PRIORITY JUNCTION

| Ø |
|--------------------|
| Project |
| Ireland 2040 |
| Building Ireland's |
| Future |

| Rev | Date | Drn | Chk'd | App'd | Description | c |
|-----|----------|-----|-------|-------|------------------------------|---|
| M01 | Nov 2021 | LF | GM | SMcG | ISSUE FOR PHASE 4 : PLANNING |] |
| | | | | | | l |
| | | | | | | ł |
| | | | | | | D |
| | | | | | | L |

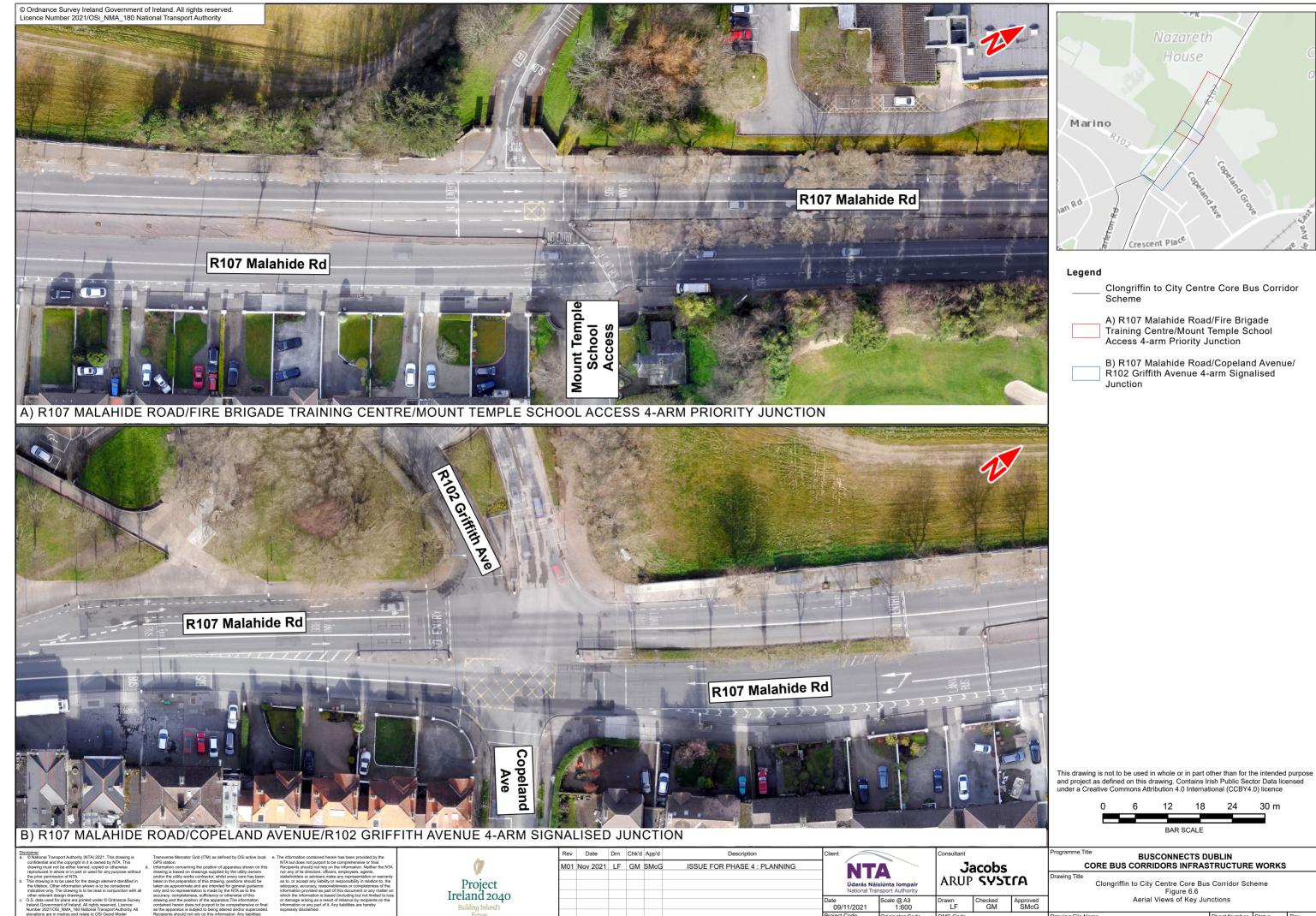
| | Consultant |
|--|-----------------|
| Údarás Náisiúnta Iompair National Transport Authority | Jaco ARUP SV |
| | |

Checked Approved SMcG 1:600 Drawn LF

bs **YSTſA** Title BUSCONNECTS DUBLIN CORE BUS CORRIDORS INFRASTRUCTURE WORKS

Clongriffin to City Centre Core Bus Corridor Scheme Figure 6.6 Aerial Views of Key Junctions

Drawing File Name
BCIDE-JAC-ENV_TT-0001_XX_00-DR-GG-0510
Sheet Number
10 of 13



Drawing File Name
BCIDE-JAC-ENV_TT-0001_XX_00-DR-GG-0511
Sheet Number
11 of 13



A) R107 MALAHIDE ROAD/BRIAN ROAD 3-ARM PRIORITY JUNCTION



Marino Crescent Place

Legend

Clongriffin to City Centre Core Bus Corridor Scheme

A) R107 Malahide Road/Brian Road 3-arm Priority Junction

B) R107 Malahide Road/Charlemont Road 3-arm Priority Junction

This drawing is not to be used in whole or in part other than for the intended purpose and project as defined on this drawing. Contains Irish Public Sector Data licensed under a Creative Commons Attribution 4.0 International (CCBY4.0) licence



| Ø |
|--------------------|
| Project |
| Ireland 2040 |
| Building Ireland's |
| Future |

| Client | Description | App'd | Chk'd | Drn | Date | Rev |
|--------|------------------------------|-------|-------|-----|----------|-----|
| | ISSUE FOR PHASE 4 : PLANNING | SMcG | GM | LF | Nov 2021 | M01 |
| | | | | | | |
| | | | | | | |
| Date | | | | | | |
| 09/ | | | | | | |

| | Consultant |
|------------------------------|------------|
| Vdarás Náisiúnta lompair | Ja |
| National Transport Authority | ARUP |

1:600

acobs SYSTIA Drawn LF Checked GM

Title
BUSCONNECTS DUBLIN
CORE BUS CORRIDORS INFRASTRUCTURE WORKS

Clongriffin to City Centre Core Bus Corridor Scheme Figure 6.6 Aerial Views of Key Junctions

Drawing File Name
BCIDE-JAC-ENV_TT-0001_XX_00-DR-GG-0512
Sheet Number
12 of 13



A) R107 MALAHIDE ROAD/MARINO CRESCENT 3-ARM PRIORITY JUNCTION



Marino Crescent Place Marino Mart Westwood Clon Dart Clon Da

Legend

_ Clongriffin to City Centre Core Bus Corridor Scheme

A) R107 Malahide Road/Marino Crescent 3arm Priority Junction

B) R107 Malahide Road/R105 Clontarf Road/ R105 Marino Mart 3-arm Signalised Junction

This drawing is not to be used in whole or in part other than for the intended purpose and project as defined on this drawing. Contains Irish Public Sector Data licensed under a Creative Commons Attribution 4.0 International (CCBY4.0) licence



B) R107 MALAHIDE ROAD/R105 CLONTARF ROAD/R105 MARINO MART 3-ARM SIGNALISED JUNCTION

a.
■ National Transport Authority (NTA) 2021. This drawing is confidential and the copyright in it is owned by NTA. This drawing must not be either loaned, copied or otherwise reproduced in whole or in part or used for any purpose with the notic permission of NTA.

reproduced in whole or in part or used for any purpose without the prior permission of NT.

This drawing is to be used for the design element identified in the titlebox. Other information shown is to be considered indicative only. The drawing is to be read in conjunction with all other relevant design drawings.

other relevant design drawings.

O.S. data used for plans are printed under @ Ordnance Survi Ireland Government of Ireland. All rights reserved. Licence Number 2021/10Si NMA_180 National Transport Authority. Al elevations are in metres and relate to OSi Geoid Model

Transverse Mercaior Grid (TM) as defined by OSI active local of GPS station.

Information concerning the position of apparatus shown on this drawing is based on drawings supplied by the utility owners and/or the utility works on the utility works of the utility works and the utility owners and/or the utility works should be taken as approximate and are intended for operard judiance only and no representation is made by the NTA as to the accuracy, completeness, sufficiency or determined of this control of the order order of the order of the order of the order order of the order order of the order order or order or order of the order of the order order or order or order of the order order or order order or order or order or order or order or order or order order or order order or order or order or order or order or order or order order or order order order order or order order

he information contained herein has been provided by the NTA but does not journot to be comprehensive or final. Recipients should not rely on the information. Neither the NTA nor any of its directors, officers, employees, agents, stakeholders or advisers make any representation or warranty as to, or accopt any liability or responsibility in relation to, the adequacy, accuracy, reasonableness or completeness of the which the information is based inflorting but not limited to loss or damage arising as a result of reliance by recipients on the information or any part of it. Any liabilities are better?

| Ø |
|-------------------------|
| Project Ireland 2040 |
| 11 Clanu 2040 |
| Building Ireland's |
| Future |

| v | Date | Drn | Cnk'a | App.a | Description | 10 |
|-----|----------|-----|-------|-------|------------------------------|----|
| 1 1 | Nov 2021 | LF | GM | SMcG | ISSUE FOR PHASE 4 : PLANNING | |
| 4 | | | | | | |
| 4 | | | | | | |
| + | | | | | | D |
| + | | | | | | Ļ |

| | Consultant |
|-----------------------------|-------------|
| darás Náisiúnta Iompair | Jacobs |
| ational Transport Authority | ARUP SYSTIA |

| Programme Title | BUSCONNECTS DUBLIN |
|-----------------|--------------------------------|
| CORE BUS | CORRIDORS INFRASTRUCTURE WORKS |

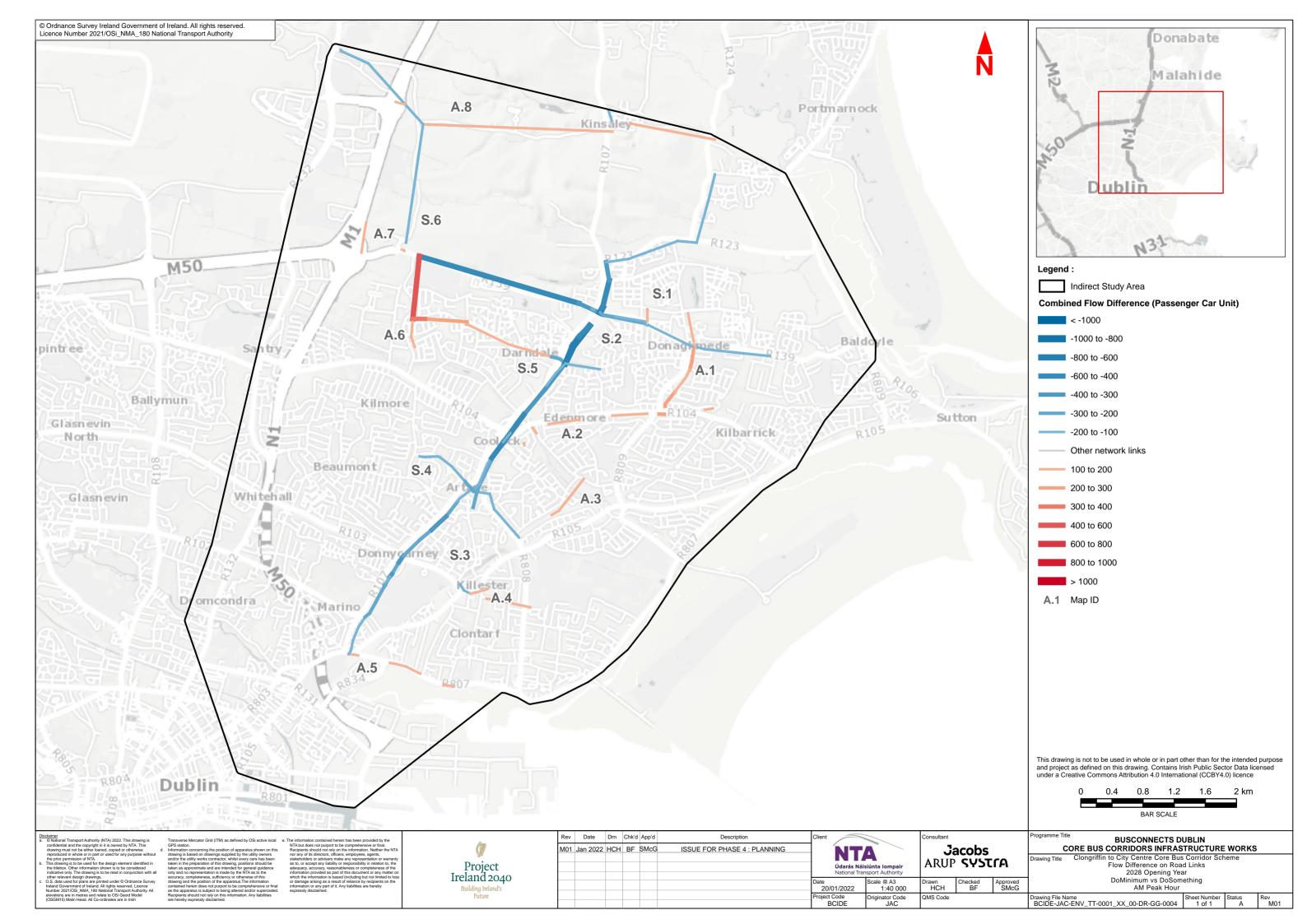
e
Clongriffin to City Centre Core Bus Corridor Scheme
Figure 6.6
Aerial Views of Key Junctions

| | Figure 6.6 |
|-----------|-------------------------------|
| red cG | Aerial Views of Key Junctions |

6.7
Flow Difference on Road
Links 2028 Opening Year
DoMinimum vs DoSomething
AM Peak Hour




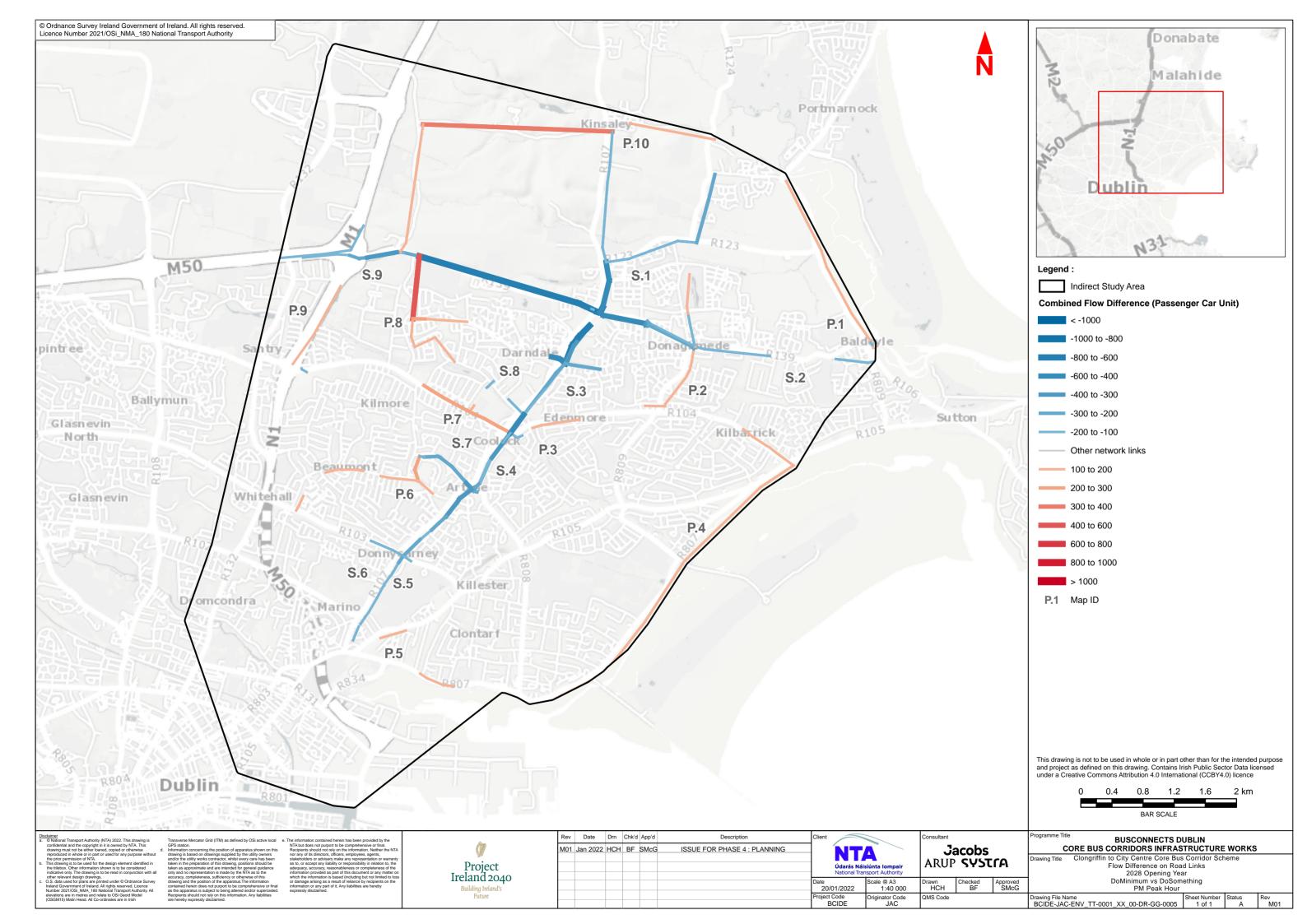




6.8
Flow Difference on Road
Links 2028 Opening Year
DoMinimum vs DoSomething
PM Peak Hour



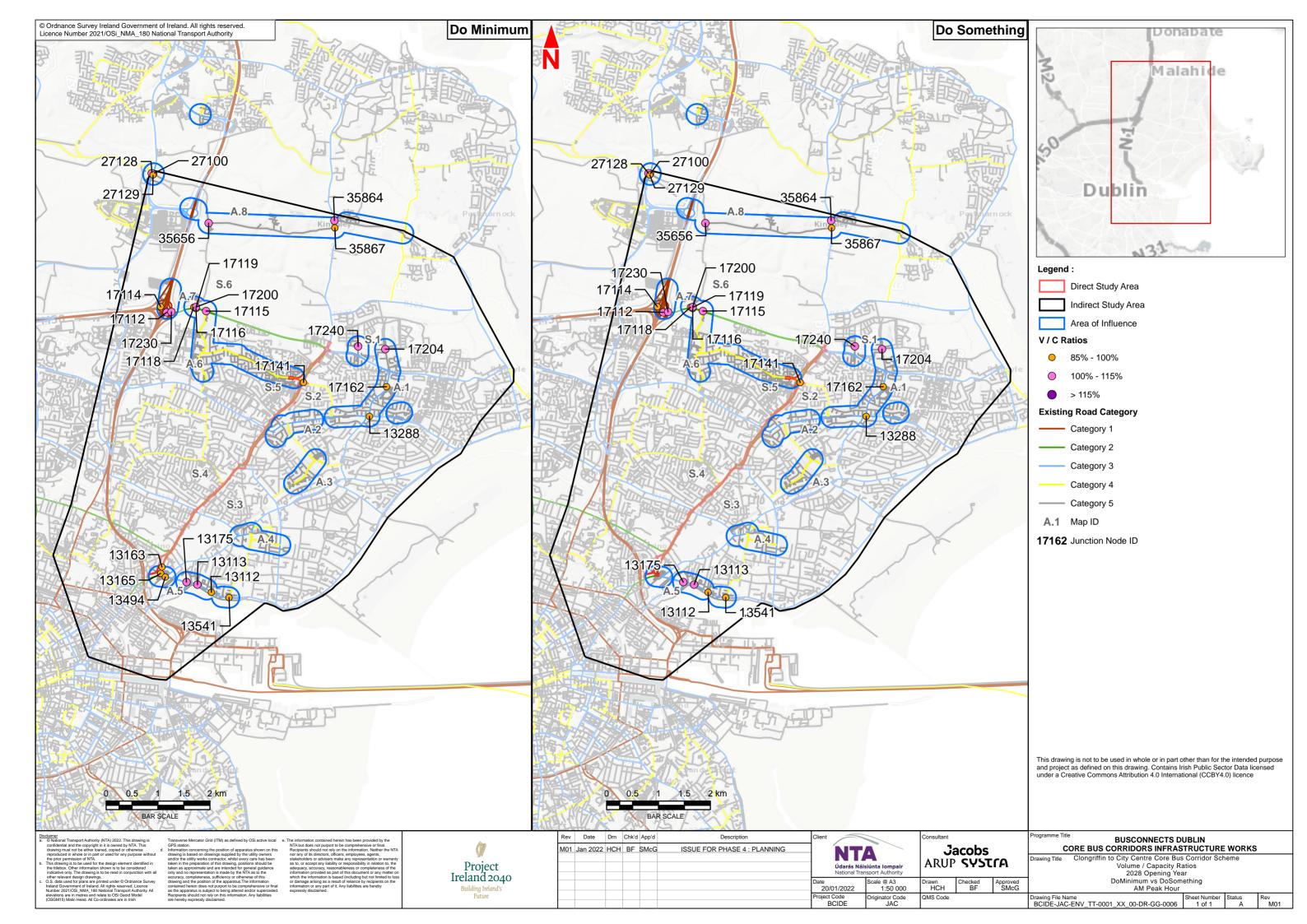




6.9
Volume/Capacity Ratios 2028
Opening Year DoMinimum vs
DoSomething AM Peak Hour



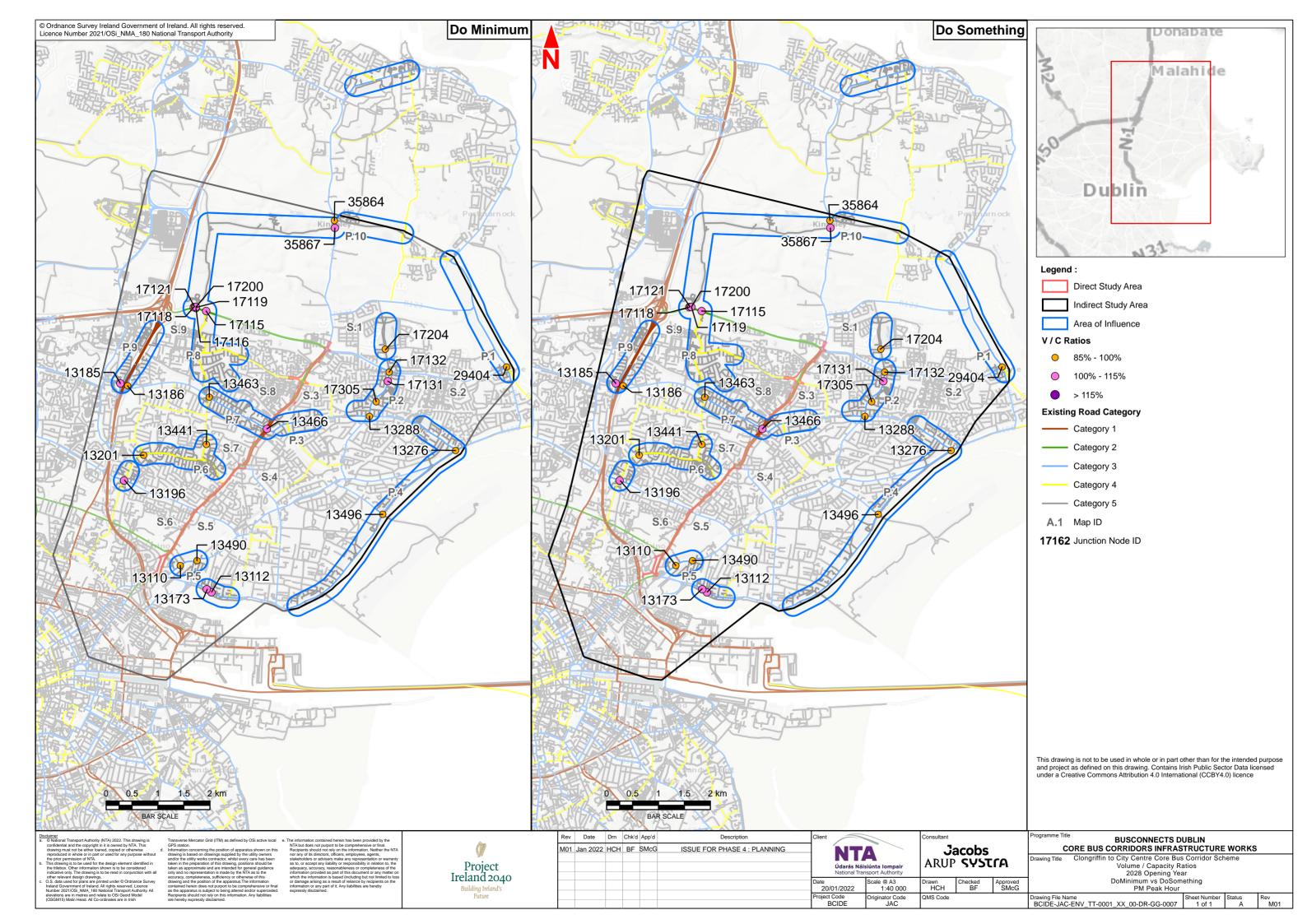




6.10
Volume/Capacity Ratios 2028
Opening Year DoMinimum vs
DoSomething PM Peak Hour



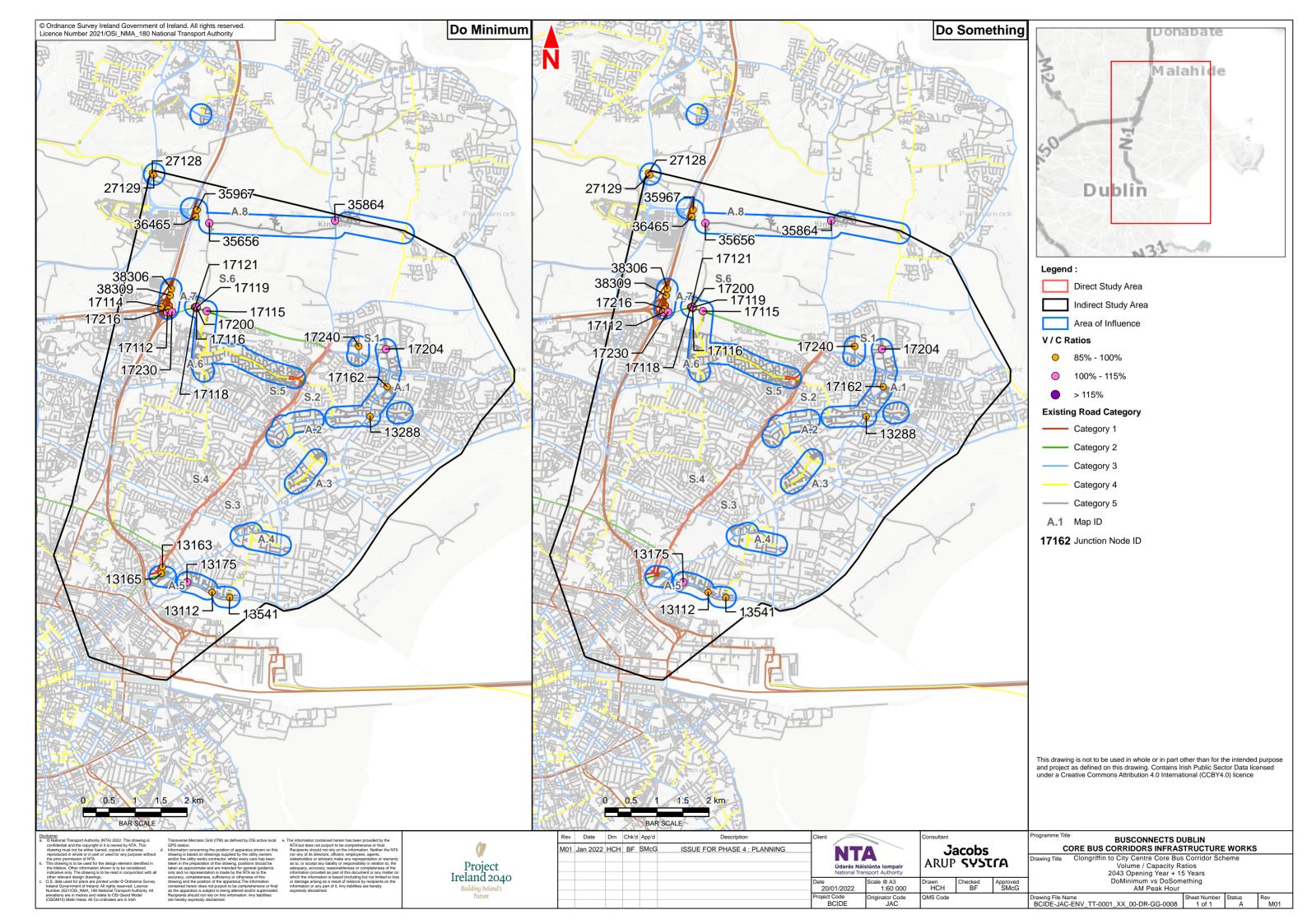




6.11 Volume/Capacity Ratios 2043 Opening Year + 15 Years DoMinimum vs DoSomething AM Peak Hour







6.12 Volume/Capacity Ratios 2043 Opening Year + 15 Years DoMinimum vs DoSomething PM Peak Hour

